

Township of Southgate Public Planning Meeting Agenda

November 27, 2024 1:00 PM Electronic Participation

Pages

4	Call	1 -	∽ i	
1	1 211	TO	()ra	P

2. Public Meeting

2.1 C25-24 - Sagheer Ahmad, Con 5 Pt Lot 12 RP 17R189 Part 9, Geographic Township of Proton, Township of Southgate

2.1.1 Background

The Purpose of the rezoning is to allow a Recreation Community Care Centre for individuals with disabilities along with a proposed residence as a Group Home on the subject lands.

The Effect of rezoning would be to permit a Group Home as defined in the Zoning By-law on the subject lands within a residential dwelling in which persons with disabilities will be living with supervision consistent with their particular needs.

2.1.2 Application and Notice of Public Meeting

5 - 18

Click <u>here</u> for the link to the application documents on the Township website.

2.1.3 Comments Received from Agencies and the Public

19 - 66

- 2.1.4 Questions from Council
- 2.1.5 Applicant or Agent
- 2.1.6 Members of the Public to Speak
- 2.1.7 Further Questions from Council

2.2	C27-24 - Cleason and Carolyn Martin - Xplore Tower Proposal,
	Con 8 Pt Lot 16, Geographic Township of Egremont, Township
	of Southgate

2.2.1 Background

The Purpose and Effect of the proposal, is that Xplore Inc has proposed a 45.0m tall lite duty steel lattice style communication tower and related radio equipment on private property at 084231 Southgate Road 8, Mount Forest, ON. The proposed new structure will enhance internet and data coverage and capacity for the surroundings areas.

2.2.2 Application and Notice of Public Meeting

67 - 82

Click <u>here</u> for the link to the application documents on the Township website.

2.2.3 Comments Received from Agencies and the Public

83 - 89

- 2.2.4 Questions from Council
- 2.2.5 Applicant or Agent
- 2.2.6 Members of the Public to Speak
- 2.2.7 Further Questions from Council
- 2.3 C28-24 Marlin and Maryanne Weber Xplore Tower Proposal, Con 17 Lot 1, Geographic Township of Proton, Township of Southgate

2.3.1 Background

The Purpose and Effect of the proposal, is that Xplore Inc has proposed a 45.0m tall lite duty steel lattice style communication tower and related radio equipment on private property at 245019 Southgate Road 24, Mount Forest, ON. The proposed new structure will enhance internet and data coverage and capacity for the surroundings areas.

	2.3.2	Application and Notice of Public Meeting	90 - 105
		Click <u>here</u> for the link to the application documents on the Township website.	
	2.3.3	Comments Received from Agencies and the Public	106 - 109
	2.3.4	Questions from Council	
	2.3.5	Applicant or Agent	
	2.3.6	Members or the Public to Speak	
	2.3.7	Further Questions from Council	
2.4	Con 1 I	- Orval and Danielle Martin - Xplore Tower Proposal, DIV 1 Lot 10 Con 2 PT Lot 22, Geographic Township of ont, Township of Southgate	
	2.4.1	Background	
		The Purpose and Effect of the proposal, is that Xplore Inc has proposed a 45.0m tall lite duty steel lattice style communication tower and related radio equipment on private property at 223044 Southgate Road 22, Durham, ON. The proposed new structure will enhance internet and data coverage and capacity for the surroundings areas.	
	2.4.2	Application and Notice of Public Meeting	110 - 125
		Click <u>here</u> for the link to the application documents on the Township website.	
	2.4.3	Comments Received from Agencies and the Public	126 - 131
	2.4.4	Questions from Council	
	2.4.5	Applicant or Agent	
	2.4.6	Members of the Public to Speak	
	2.4.7	Further Questions from Council	

3. Adjournment

The meeting adjourned at [TIME].



The corporation of The Township of Southgate

Application for planning amendment Official plan and zoning by-law

ions:		-	w 66-2012)** For office use on	v
ease check all applicable boxes and ans	swer all		COC OIL	4
plicable questions		File	no: (25-24	
I measurements MUST be in metric uni	ts.		-Consult Date: Aug	,2024
mperial Units will not be accepted)		Dat	e received: A A 20	2024
lditional information may be attached i	f necessa	ry Dat	te accepted 50135.	200
complete applications will be returned		Acc	epted by:	3
ne Township reserves the right to ask for	or more	Rol	1 # 42 07 0000	0818
formation or clarification pertaining to t	this		servation authority fe	e
plication at a later time		req	uired: SVCA ·	-
orther information is on the last two page	ges for yo		er information:	
pplications are not accepted without the	e required	1		
es	-			
applications for zoning by-law amends	ment or			
ficial Plan Amendment must				
				_
	Major	\$2,000.00	application fee <i>plus</i> contingency fee application fee <i>plus</i>	
		+=	philadeloll lee pids	
attaces as for	200 0	\$5,000.00	contingency fee	
ntingency fee required for all Official i		\$5,000.00	contingency fee	
ntingency fee required for all Official in Amendment to the Zoning By-law	,	\$5,000.00 ndment ap \$1,300.00	contingency fee pplications application fee	
	M ajor	\$5,000.00 ndment ap \$1,300.00 \$2,166.00	o contingency fee oplications oplication fee application fee	
Amendment to the Zoning By-law	Major Major	\$5,000.00 ndment ap \$1,300.00 \$2,166.00 \$2,500.00	contingency fee pplications application fee	
Amendment to the Zoning By-law	Major Major	\$5,000.00 ndment ap \$1,300.00 \$2,166.00 \$2,500.00	o contingency fee oplications oplication fee application fee	
Amendment to the Zoning By-law ontingency fee required only for comp Removal of a Holding Provision	Major Major	\$5,000.00 ndment ap \$1,300.00 \$2,166.00 \$2,500.00 cations	contingency fee pplications application fee \$6 application fee contingency fee	
Amendment to the Zoning By-law	Major Major Major Mex appli	\$5,000.00 ndment ap \$1,300.00 \$2,166.00 \$2,500.00 cations \$542.00 a	o contingency fee oplications oplication fee application fee	
Amendment to the Zoning By-law ontingency fee required only for comp Removal of a Holding Provision	Major Major Major Olex appli Or	\$5,000.00 ndment ap \$1,300.00 \$2,166.00 \$2,500.00 cations \$542.00 a \$1,625.00	o contingency fee oplications of application fee of contingency fee of application fee	१ २००
Amendment to the Zoning By-law ontingency fee required only for comp Removal of a Holding Provision with a related Site Plan Application	Major Major Major Olex appli Or	\$5,000.00 ndment ap \$1,300.00 \$2,166.00 \$2,500.00 cations \$542.00 a \$1,625.00 \$111.00	o contingency fee oplications of application fee of contingency fee of contingency fee of application fee plus of application fee plus	?
Amendment to the Zoning By-law contingency fee required only for comp Removal of a Holding Provision with a related Site Plan Application Temporary Use By-Law Amendme	Major Major Major Olex appli Or	\$5,000.00 ndment ap \$1,300.00 \$2,166.00 \$2,500.00 cations \$542.00 a \$1,625.00 \$111.00	o contingency fee oplications of application fee of contingency fee of application fee	?
Amendment to the Zoning By-law ontingency fee required only for comp Removal of a Holding Provision with a related Site Plan Application	Major Major Major Olex appli Or	\$5,000.00 ndment ap \$1,300.00 \$2,166.00 \$2,500.00 cations \$542.00 a \$1,625.00 \$111.00	o contingency fee oplications of application fee of contingency fee of contingency fee of application fee plus of application fee plus	१ २००
Amendment to the Zoning By-law contingency fee required only for comp Removal of a Holding Provision with a related Site Plan Application Temporary Use By-Law Amendme	Major Major Major Olex appli Or	\$5,000.00 ndment ap \$1,300.00 \$2,166.00 \$2,500.00 cations \$542.00 a \$1,625.00 \$111.00	o contingency fee oplications of application fee of contingency fee of contingency fee of application fee plus of application fee plus	(৭০০
Amendment to the Zoning By-law contingency fee required only for comp Removal of a Holding Provision with a related Site Plan Application Temporary Use By-Law Amendment er Required Fees: Public Notice Sign Fee	Major Ma Major Ma Major Ma Ma Major Ma Ma Ma Ma Ma Ma Ma Ma Ma Ma Ma Ma Ma	\$5,000.00 ndment ap \$1,300.00 \$2,166.00 \$2,500.00 cations \$542.00 a \$542.00 a \$1,625.00 \$111.00 a \$2,500.00	o contingency fee oplications o application fee o contingency fee o contingency fee o application fee plus o contingency fee	१ २००
Amendment to the Zoning By-law contingency fee required only for comp Removal of a Holding Provision with a related Site Plan Application Temporary Use By-Law Amendment Item Required Fees:	Major Major Major or ent	\$5,000.00 ndment ap \$1,300.00 \$2,166.00 \$2,500.00 cations \$542.00 a \$542.00 a \$111.00 \$2,500.00 \$260.00	o contingency fee oplications of application fee of application fee of contingency fee of application fee application fee of ap	(noo
Amendment to the Zoning By-law contingency fee required only for comp Removal of a Holding Provision with a related Site Plan Application Temporary Use By-Law Amendment Per Required Fees: Public Notice Sign Fee Conservation Authority Fees	Major Major Major or ent	\$5,000.00 ndment ap \$1,300.00 \$2,166.00 \$2,500.00 cations \$542.00 a \$542.00 a \$1,625.00 \$111.00 \$2,500.00 \$260.00 Call direct	o contingency fee oplications of application fee of application fee of contingency fee of application fee of	(৭০০
Amendment to the Zoning By-law contingency fee required only for comp Removal of a Holding Provision with a related Site Plan Application Temporary Use By-Law Amendment er Required Fees: Public Notice Sign Fee	Major Major Major or ent	\$5,000.00 ndment ap \$1,300.00 \$2,166.00 \$2,500.00 cations \$542.00 a \$542.00 a \$1,625.00 \$111.00 \$2,500.00 \$260.00 Call direct	o contingency fee oplications of application fee of application fee of contingency fee of application fee application fee of ap	(noo
Amendment to the Zoning By-law contingency fee required only for comp Removal of a Holding Provision with a related Site Plan Application Temporary Use By-Law Amendme er Required Fees: Public Notice Sign Fee Conservation Authority Fees Ey County Review Fee tee on fees:	Major Major Major or ent	\$5,000.00 ndment ap \$1,300.00 \$2,166.00 \$2,500.00 cations \$542.00 a \$542.00 a \$1,625.00 \$111.00 a \$2,500.00 Call direct	o contingency fee oplications of application fee of application fee of contingency fee of application fee plus of contingency fee style of the contingency fee of the contingency fee of the contingency fee of the contingency fee	(200
Amendment to the Zoning By-law Contingency fee required only for comp Removal of a Holding Provision with a related Site Plan Application Temporary Use By-Law Amendme er Required Fees: Public Notice Sign Fee Conservation Authority Fees Expression Fees: application fees were adopted and application fees were ado	Major Major Major or ent SVCA GRCA	\$5,000.00 ndment ap \$1,300.00 \$2,166.00 \$2,500.00 cations \$542.00 a \$542.00 a \$1,625.00 \$111.00 \$2,500.00 Call directed approximately approx	o contingency fee coplications of application fee of application fee of contingency fee	(%)
Amendment to the Zoning By-law contingency fee required only for comp Removal of a Holding Provision with a related Site Plan Application Temporary Use By-Law Amendment Per Required Fees: Public Notice Sign Fee Conservation Authority Fees Conservation Authority Fees Public Notice Sign Fee	Major	\$5,000.00 ndment ap \$1,300.00 \$2,166.00 \$2,500.00 cations \$542.00 a \$542.00 a \$1,625.00 \$111.00 \$2,500.00 \$260.00 Call directed approximately the time appro	o contingency fee oplications of application fee of	ใ ∿o0
Amendment to the Zoning By-law entingency fee required only for comp Removal of a Holding Provision with a related Site Plan Application Temporary Use By-Law Amendme er Required Fees: Public Notice Sign Fee Conservation Authority Fees Expression County Review Fee e on fees: application fees were adopted and app	Major	\$5,000.00 ndment ap \$1,300.00 \$2,166.00 \$2,500.00 cations \$542.00 a \$542.00 a \$1,625.00 \$111.00 \$2,500.00 \$260.00 Call directed approximately the time appro	o contingency fee oplications of application fee of	₹°S

Contingency fees will be utilized to cover costs associated with this application when deemed necessary by the Township of Southgate, i.e. professional consultants and legal advice. Any portion of the contingency fee not used in connection with the review and completion of an application will be returned. The applicant further agrees to pay any additional costs and expenses beyond the initial contingency fee which shall be determined by staff of the Corporation of the Township of Southgate in the event that the amount of the initial contingency fee taken is insufficient.

Be advised that the applicant or a representative is expected to appear at any meetings (including the public meeting) to explain the proposal and answer any questions that may arise. Failure to do so may result in deferral of the application and increased costs.

Part A Owner/Agent/Application information the applicant

Name of registered owner: Saghe	er Ahmad	
Mailing address:		
Phone#: (H)_	(B)	
Email Address:		
Si I		
Name of applicant: Sagheer Ahma	ad	
Mailing address:		
Phone#:	Email:	
Applicant's Relationship to Subject	ct Lands:	
Registered Property Owner		
☐ Holder of Option to Purchase	Subject Lands	
☐ Signing Officer of Corporation	n	
Other [Specify]		0
		Rafael Martins (RDA Design
4. Send all correspondence to (cho 5. Preferred Method of communicat 6. Name any mortgages, charges of Mailing Address: Phone#:	tion:	ect to the subject lands:
т	Part B The subject lands	
7. Location of subject property (for	rmer municipality):	
	rmer municipality): Township of Proton	☐ Village of Dundalk
	Township of Proton	☐ Village of Dundalk
☐ Township of Egremont ☐	Township of Proton inty Road 14	☐ Village of Dundalk
Road/street and number: Grey Cou	Township of Proton inty Road 14	☐ Village of Dundalk
Road/street and number: Grey Courtax Roll#: 42070900010818	Township of Proton inty Road 14	☐ Village of Dundalk

2|Page

	fn 10, D		_m o ea aff	lepth_3 ected b	y th	1m area_39788.06 / 3.97sq m/lis application if only a portion of the entire 557.43 sq.m / 1.45 ha)	ha
	=	butting and nearby					_
	or ha	ve a legal interest in , describe to what e	n any extent	lands a	butl	e owner or applicant of the subject lands ow ting the subject lands? Yes \(\textstyle \textst	n —
	North South	Residential Residential				East Residential West Residential	
	(c)	Agricultural livestoc	k ope	rations			
o livestock operation ithin 450 metres	prepa	re a sketch showing	locat	tions ar	nd ap	ated within 450 metres of the subject lands opproximate size of livestock barns (as per and you must fill out Schedule "A".	,
	12.	Environmental Cor	nstrai	nts			
		Indicate whether a subject lands:	any o	f the fo	ollov	ving environmental constraints apply to th	ıe
				tlands Iplains		ANICITA (autoria de la composición del composición de la composici	
		Streams, Ravines Water d Areas & Forest Ma heries, Wildlife & Er Heritage	r Reso anage nviror	ources ement nment	00000	Aggregate Resources Thin Overburden Solid Waste Management	0000
	13. 0	fficial Plan					
	I	ndicate the current (Officia	al Plan I	Desi	gnation:	
		Neighbourhood A Downtown Commer Arterial Commer Indusi Public Sp Special Policy A Major Open Sp Village Commu	rcial rcial trial ace area ace	0000000		Rural Inland Lakes Space Extensive Industrial/Commercial Hazard Lands Wetlands	
	14. Z	oning By-law					
		Present zoning Resi	identia	l Type 6	S Zor	ne (R6)	
		Requested zoning F	Recrea	tional C	omn	nercial Zone (C5)	

3|Page

15. Specific proposed us	se(s) of subject property that this amendment would
authorize: (provide a	a sketch showing locations and approximate size for each
building or structure	2)
Residential Use with	a Community Recreational Care Centre. Cosoup Hon
For Official Plan Ame	endment Applications Only:
16. Please answer the f	following about this proposed Official Plan Amendment:
	nange or replace a designation in the Official Plan? Replaces \square
17. Is this application t	to implement an alteration to the boundary of an area of
	plement a new area of settlement?
Yes 🗖	No 🗖
If yes, please provide t that deals with this ma	he details of the official plan or the official plan amendment tter.
Yes 🗖 No	the details of the official plan or official plan amendment that
19. Is the application Plan Amendment	being submitted in conjunction with a proposed County Official
If yes, please provide to deals with this matter.	the details of the official plan or official plan amendment that
ype of building/structu	ire
Setbacks:	
ront lot line	rear lot line
ide lot line	
Building/structure:	
415	

	dimensions / floor	area	
	e date the existing building(s) or structure(s) on the enstructed:	subject land	were
	th of time that the existing uses of the subject land I	have continue	ed:
	sed use is residential, indicate proximity of subject la (parks, schools, etc.):		
	reason(s) for requesting amendment(s), if not suffici e attached:	ent space, a	cover letter
4. Has the	subject land ever been the subject of a Zoning By-lan	w Amendmen	t?
If	yes, and if known, specify the file number and status	s of the applic	cation:
	Servicing for subject land	Sara Mich	
	ties existing or proposed for subject lands:		
type of		existing	proposed
	provincial highway		
	municipal road, maintained year round		
	municipal road, seasonally maintained		
	_other public road		
please s	pecify Grey County Road 14		
	right of way available		
	pecify		
please s	water access available		
please s	water access available the parking and docking facilities and the approxima	ate distance d	of these
Describe facilities	water access available the parking and docking facilities and the approximate water supply	ate distance d	
Describe facilities	water access available the parking and docking facilities and the approximate water supplymunicipally operated piped water system		
Describe facilities	water access available the parking and docking facilities and the approximate water supply municipally operated piped water system privately owned/operated individual well		
Describe facilities	water access available the parking and docking facilities and the approximate water supply municipally operated piped water system privately owned/operated individual well privately owned/operated communal well		
Describe facilities	water access available the parking and docking facilities and the approximate water supply municipally operated piped water system privately owned/operated individual well privately owned/operated communal well lake or other water body		
Describe facilities	water access available the parking and docking facilities and the approximate water supply municipally operated piped water system privately owned/operated individual well privately owned/operated communal well lake or other water body		
Describe facilities type of	water access available the parking and docking facilities and the approximate water supply municipally operated piped water system privately owned/operated individual well privately owned/operated communal well lake or other water body pecify other means		proposed
Describe facilities type of	water access available the parking and docking facilities and the approximate water supply municipally operated piped water system privately owned/operated individual well privately owned/operated communal well lake or other water body		
please s Describe facilities type of please s please s	water access available the parking and docking facilities and the approximate water system privately operated piped water system privately owned/operated individual well privately owned/operated communal well lake or other water body pecify other means pecify	existing	proposed
please s Describe facilities type of please s please s	water access available the parking and docking facilities and the approximate water system privately operated piped water system privately owned/operated individual well privately owned/operated communal well lake or other water body pecify other means pecify storm water management		proposed
please s Describe facilities type of please s please s	water access available the parking and docking facilities and the approximate water supply municipally operated piped water system privately owned/operated individual well privately owned/operated communal well lake or other water body pecify other means pecify storm water management storm drainage sewer pipe	existing	
please s Describe facilities type of please s please s	water access available the parking and docking facilities and the approximate water supply municipally operated piped water system privately owned/operated individual well privately owned/operated communal well lake or other water body pecify other means pecify storm water management storm drainage sewer pipe ditch	existing	proposed
please s Describe facilities type of please s please s type of	water access available the parking and docking facilities and the approximate water supply municipally operated piped water system privately owned/operated individual well privately owned/operated communal well lake or other water body pecify other means pecify storm water management storm drainage sewer pipe	existing	proposed

please specify			
		existing	propose
type of sewage disposal		CAISCING	p. 0 p
municipally operated sanitary set		K 	
privately owned/operated individ		-	
privately owned/operated commu	inai septic		
privy			
other means			-
please specify			
Is there an approved Site Plan and/or a Si any portion of the subject lands? Yes No V	te Plan Contro	l Agreement in	effect on
		sont boon annli	ed for?
If yes, has an amendment to the Site Plan Yes No	and/or Agreen	lent been appn	cu ioi.
Are there any easements, rights-of-way, reagreements applicable to the subject lands include applicable Site Plan if applicable.) Yes ☑ No □	estrictions, cov ? (if yes, desc	enants, or other ribe what they	er are and
Par	t C		
The pro	oposal		
Proposal to re-zone the subject land from R6 to C5 to allow Care Centre for individuals with disabilities.	v a Residential hom	e to have a Recreation	nal Communi
Proposal to re-zone the subject land from R6 to C5 to allow	v a Residential hom	e to have a Recreation	nal Communi
Proposal to re-zone the subject land from R6 to C5 to allow	mendment(s).	e to have a Recreation	nal Communi
Proposal to re-zone the subject land from R6 to C5 to allow Care Centre for individuals with disabilities. 20. Describe the reasons for the proposed a	mendment(s).	e to have a Recreation	nal Communi
Proposal to re-zone the subject land from R6 to C5 to allow Care Centre for individuals with disabilities. 29. Describe the reasons for the proposed a Current Zoning By-Law does not allow the proposed uses 30. Describe the timing of the proposed deviations are considered as a constant of the proposed of the proposed deviations.	mendment(s). of the subject land		nal Communit
Proposal to re-zone the subject land from R6 to C5 to allow Care Centre for individuals with disabilities. 29. Describe the reasons for the proposed a Current Zoning By-Law does not allow the proposed uses	mendment(s). of the subject land		nal Communit
Proposal to re-zone the subject land from R6 to C5 to allow Care Centre for individuals with disabilities. 29. Describe the reasons for the proposed a Current Zoning By-Law does not allow the proposed uses 30. Describe the timing of the proposed deviations are considered as a constant of the proposed of the proposed deviations.	mendment(s). of the subject land		nal Communi
Proposal to re-zone the subject land from R6 to C5 to allow Care Centre for individuals with disabilities. 29. Describe the reasons for the proposed a Current Zoning By-Law does not allow the proposed uses 30. Describe the timing of the proposed deviations are considered as a constant of the proposed of the proposed deviations.	mendment(s). of the subject land		nal Communi
Proposal to re-zone the subject land from R6 to C5 to allow Care Centre for individuals with disabilities. 29. Describe the reasons for the proposed a Current Zoning By-Law does not allow the proposed uses 30. Describe the timing of the proposed deviations are considered as a constant of the proposed of the proposed deviations.	mendment(s). of the subject land		nal Communit
Proposal to re-zone the subject land from R6 to C5 to allow Care Centre for individuals with disabilities. 29. Describe the reasons for the proposed a Current Zoning By-Law does not allow the proposed uses 30. Describe the timing of the proposed devoted by the propose	mendment(s). of the subject land. velopment, incl	uding phasing.	Irologic
Proposal to re-zone the subject land from R6 to C5 to allow Care Centre for individuals with disabilities. 29. Describe the reasons for the proposed a Current Zoning By-Law does not allow the proposed uses 30. Describe the timing of the proposed dev. Not Yet Determined. 31. Additional Supporting Documents List any supporting documents: (e.g. Envi Report, Traffic Study, Market Area Study,	mendment(s). of the subject land. velopment, incl	uding phasing.	Irologic

			Part	D		
		Sta	tement of	compliance		
32. Is	this applicat (1) of the Plan Yes 🗹	ion consisten nning Act? No 🗖	it with the po	olicy stateme	ents issued und	er subsection
33. Is	the subject in the plans?	and within a	n area of lan	d designate	d under any pro	vincial plan
	Yes 🗖	No ☑				
If yes, applica	explain how able provincia	the applicati	on conforms ns.	with or does	s not conflict wi	th the
If yes, applica	explain how able provincia	the applicati	on conforms	with or does	s not conflict wi	th the
If yes,	explain how able provincia	the applicati	on conforms	with or does	s not conflict wi	th the
If yes,	explain how able provincia	the applicati	on conforms	with or does	s not conflict wi	th the
applica	adie provincia	Ad	ditional reg	uirements	s not conflict wi	

OR

b) a sketch drawn to scale showing the following:

subject of the amendment.

- Boundaries and dimensions of the subject land.
 - 2) Location, size and type of all existing and proposed buildings and structures on the subject land, indicating the distance of the buildings or structures from the front yard lot line, rear yard lot line and the side yard lot lines.

the subject land. This survey should clearly indicate the land which is the

- 3) Approximate location of all natural and artificial features on the subject land and on land that is adjacent to the subject land that, in the opinion of the applicant, may affect the application. Examples include
- opinion of the applicant, may affect the application. Examples include buildings, railways, roads, watercourses, drainage ditch, river or stream banks, wetlands, wooded areas, wells and septic tanks.

 4) Current use(s) on land that is adjacent to the subject land.

 5) Location, width and name of any roads within or abutting the subject land, indicating whether it is an unopened road allowance, a public traveled road, a private road or a right of way.

 6) If access to the subject land is by water only, the location of the
- 6) If access to the subject land is by water only, the location of the parking and docking facilities to be used.
- 7) Location and nature of any easement affecting the subject land.
- 8) North Arrow

Other information	
35. Is there any other information that you think may be useful to the municipality or other agencies in reviewing the application? If so, explain below or attach on a separate page:	

8 | Page

Part E Authorization and affidavit

36. Owner's Consent (Freedom of Information):

In accordance with the provision of the Planning Act, it is the policy of the Municipality to provide public access to all development applications and supporting documentation.

onsent, in accordance on and Protection of and any supporting d solicitors, as well a other review agencie general public.
2024-07-20
date
date
For and an
to act as
2024 07 00
2024-07-20 date
uate
date
oon the premises pections of the
2024-07-20
date
date
date

9|Page

Solemn declaration

39.Affidavit

To be completed by owner(s), agent(s), or applicant(s) having completed the application form

Note: This Affidavit must be signed in the presence of a Commissioner for Taking Oaths.

I/ (We) SAGHEER AHMAD
Name(s)

of the Boom for of Legion county/region

Solemnly declare that all statements contained in this application and all the information provided is true, and I/we make this solemn declaration conscientiously believing it to be true and knowing that it is of the same force and effect as if made under oath and by virtue of the Canada Evidence Act.

Declared before me at the:

Tourship of Southacte in County of Grey county/region

This 25 day of September , 2021

Signature of Commissioner

Holly Malynyk, a Commissioner, etc., Province of Ontario, for The Corporation of the Township of Southgate. Signature of Applicant

SASIFIER AITM AD

Signature of Applicant

print name

Schedule "A"

Supplementary Information - Agricultural Lands

Agricultural Property History on the subject parcel (i) What type of farming has been or is currently being conducted? Beef Dairy Swine Poultry Sheep Cash Crop Other (describe) Vacant Land		
Describe in detail the size, age and feed type used for the type of farming conducted:		
(i) How long have you owned the farm? Land was bought Vacant		
(ii) Are you actively farming the land (or – do you have the land farmed under your supervision)?Yes – For how long?		
No – When did you stop farming? Land is Vacant For what reason did you stop farming?		
(iii) Area of total farm holding:		
(v) Do you own any other farm properties?		
(vi) Do you rent any other land for farming purposes?		
(vii) Is there a barn on the subject property?		
How big is the barn?		
What is the capacity of the barn, in terms of livestock?		

00	Indicate the manure storage facilities on the subject lands Storage already exists No storage required (manure/material is stored for less than 14 days) Liquid inside, underneath slatted floor outside, with permanent, tight fitting cover (treated manure/material) outside, no cover outside, with a permanent floating cover outside, no cover, straight-walled storage outside, roof but with open sides outside, no cover, sloped-sided storage Solid inside, bedded pack outside, covered	
	 outside, no cover, >= 30% DM outside, no cover, 18-30% DM, with covered liquid runoff storage outside, no cover, 18-30% DM, with uncovered liquid runoff storage 	
(ix)	Are there any barns on other properties within 450 meters (1,476.38 ft) of the subject lands? ☐ Yes ☑ No	
sketch regard	, these barns and distances to the subject property must be shown on the n. The following questions must be answered for each property containing a barn dless of current use.	
(x) W	hat type of farming has been conducted on this other property?	
(xi)	Indicate the number of tillable hectares on other property:	
(xii)	Indicate the size of the barn(s):	
(xiii)	Capacity of barn in terms of livestock:	
(xiv) at	Manure Storage facilities on other property (see storage types listed in question pove)	
Additional information will be required for Minimum Distance Separation (MDS) calculations – please discuss this with Planning Staff prior to submitting your application		

| Page

Zoning amendment process

Purpose: a zoning by-law amendment is required to change a zone symbol on a property to permit expanded or different land uses on a specific property. A zoning by-law amendment may also be requested to change a zone provision (setback or similar regulation) or general provision.

Process: Discuss your proposal with the municipal planning department prior to submitting your application. Make your application to the planning department along with the required fee. A planning staff report will be prepared and a public meeting will be set. The applicant will be advised of the time and date of this meeting and invited to make representation at this time in order to explain why the zoning amendment request is being made.

You can expect a decision on your application within 150 days. This time is used to review the application, set up a public meeting, post the required public notice, draft a zoning by-law amendment and ensure that all other required documentation is in order.

At least 20 days prior to the public meeting, notice of the public meeting is either sent to every assessed property within 120 metres (400 feet) of the subject property or a notice is placed in the appropriate local newspaper. The applicant or a representative must attend the public meeting to explain why the zoning amendment is required to members of the Council and the public, as well as answer any questions that may arise.

A site plan and agreement may be required to be negotiated prior to any further proceedings of the rezoning process. Following the public meeting and if Council is satisfied with the application, an amending by-law will be considered by Council. Should the by-law be passed, a notice of passing is prepared and sent to everyone on the first mailing list or published in the newspaper. A 20 day appeal period is required to be included in this notice to allow anyone to appeal the by-law to the Ontario Municipal Board.

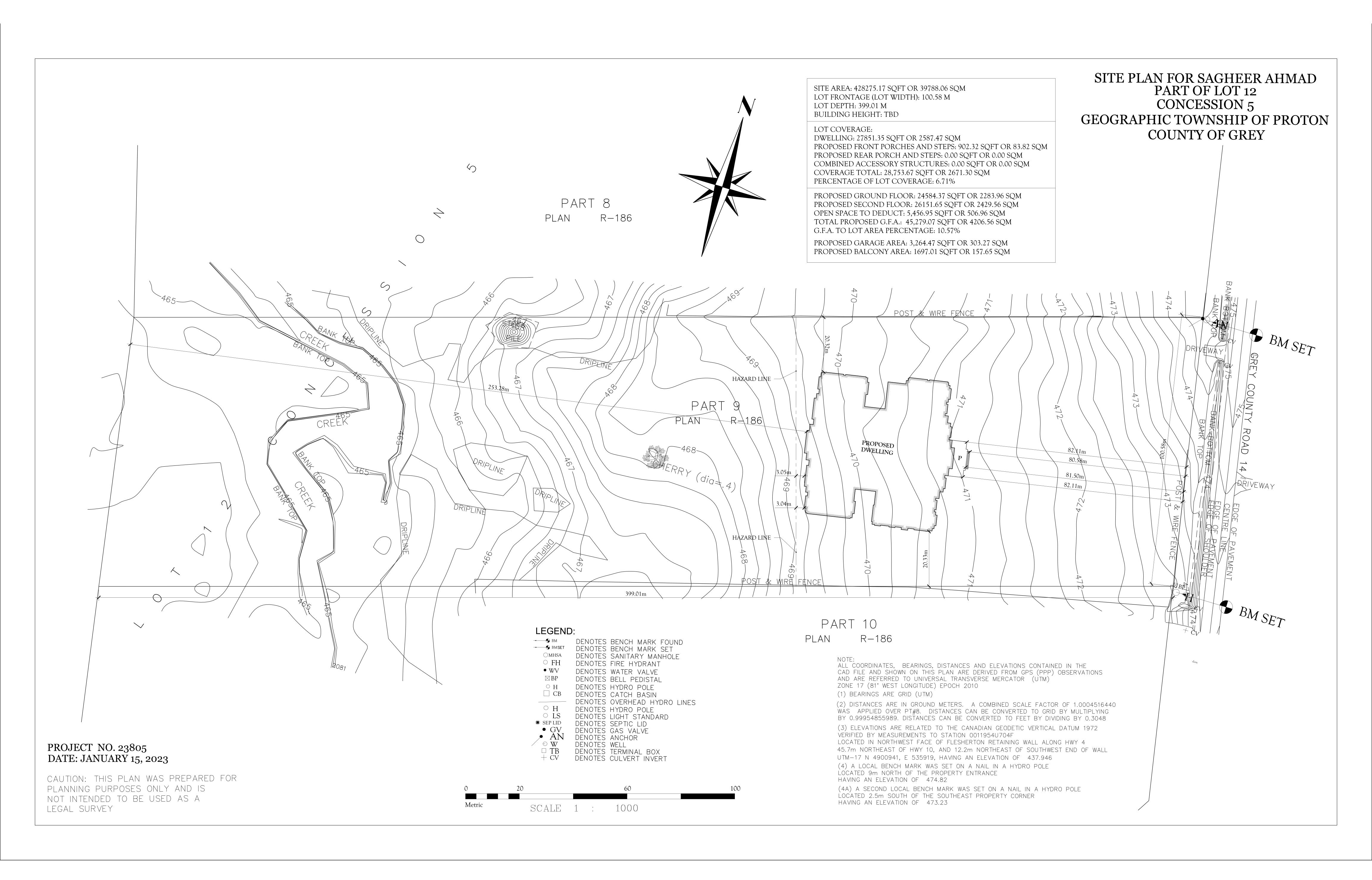
Should your application not be approved by Council, you also have the right to appeal to the Local Planning Appeals Tribunal within the same 20 day appeal period. More information is available by contacting the municipal planning department or on the Web at: http://elto.gov.on.ca/news/local-planning-appeal-tribunal/

If the application is approved and no appeal is filed, a notice of no appeal is prepared and sent to the applicant at which time the process is now completed. A building permit would not be available for any works associated with the by-law until the appeal period has passed and if no appeals were filed.

Zoning by-law amendment process summary

- Pre-consultation (required by By-law 66-2012)
- Submit application
- Clerk sets a public meeting Notice sent to neighbours within 120 metres (400 feet) and various agencies, 20 days prior to public meeting.
- Public meeting Applicant and/or agent should attend to resolve any potential concerns. Council will consider the proposal and may pass a by-law that meeting.
- Appeal period
 After a Notice of Passing for the by-law amendment is sent to neighbours within 120 metres (400 feet) and agencies, 20 day appeal period begins.
- Decision final
 If not appeal is filed with the Township within the appeal period, the process is complete and the zoning by-law amendment is in full force and effect.
 - ***please do not return this page***

13 | Page





595 9th Avenue East, Owen Sound Ontario N4K 3E3 519-372-0219 / 1-800-567-GREY / Fax: 519-376-7970

November 18, 2024

Elisha Milne, Legislative and Planning Coordinator Township of Southgate emilne@southgate.ca

RE: Zoning By-law Amendment C25-24 -Ahmad

CON 5 PT LOT 12 RP 17R186; PART 9 (no civic address)

Township of Southgate Roll: 420709000108180 Owner: Sagheer Ahmad

Dear Elisha Milne,

This correspondence is in response to the above noted application. We have had an opportunity to review the application in relation to the Provincial Planning Statement (PPS) and the County of Grey Official Plan (OP). We offer the following comments.

Proposal

The Purpose of the rezoning is to allow a Recreation Community Care Centre for individuals with disabilities along with a proposed residence as a Group Home on the subject lands.

The Effect of rezoning would be to permit a Group Home as defined in the Zoning Bylaw on the subject lands within a residential dwelling in which persons with disabilities will be living with supervision consistent with their particular needs.

The subject lands are identified as the following in the County Official Plan:

- Schedule A Land Use Types Rural, Hazard and Provincially Significant Wetland
- Appendix B Constraint Mapping Significant Woodlands

Land Use

Schedule A of the County OP designates the subject lands as Rural. Outside of settlement areas, the Rural land use type offers flexibility economic development, tourism, residential, and recreation. While there is greater flexibility, farming and resource uses are still to be given priority for protection.

- 1. Residential dwellings, as well as institutional and resource based recreational uses are permitted in the rural designation. Staff note that the applicant has requested a zoning change to Recreational Commercial zone (C5) to permit a residential use with a community recreational care center, while the notice of public meeting references a group home. Staff request additional clarification be provided. Should the intent of the proposed development include a resource based recreational use, staff recommend that the applicant or their agent submit a planning justification letter detailing how the proposed development meets the criteria described in Section 5.4.2(8).
- 2. The application materials, staff understand that there is no livestock operation within 450m of the proposed development however, and note that no MDS calculations were provided. Where new residential dwellings are permitted on existing lots of record, the MDS formulae is applied to the new house. Additional comments in this regard should be received from municipal staff.

Further to the above, Section 9.18 states that:

RESOURCE BASED RECREATIONAL USES must mean those recreational uses where the prime reason for location by their very nature, require certain natural attributes for their location including the availability of large lots or land areas. Uses permitted may include passive and active recreational facilities and associated commercial and residential uses. Such uses can include water-based recreation, campgrounds, lodges/resorts and skiing/snowboarding facilities.

The Grey County Official Plan encourages a variety of housing types to satisfy the present and future social, health, safety, and well-being requirements of residents, including housing opportunities that address the needs of persons with physical, sensory, and mental health disabilities. Section 4.2.3 states that:

"Social and Special Needs Housing" is considered "non-market" housing, and refers to housing that is provided or owned only by public or private non-profit organizations; targeted towards a specific at risk population, including: people who have specific needs beyond economic needs, unemployed, physically and intellectually disabled, those experiencing mental health and addictions, those with mental health illnesses, the terminally ill, victims of domestic violence.

Grey County is primarily responsible for supplying, maintaining, and administering social and special needs housing, although there are additional suppliers including not-for-profits and private sector companies. There is a recognized need for the County to take leadership in ensuring Social housing needs are met. The County will actively look to:

 Direct new social housing units towards designated Primary Settlement Areas to ensure residents live close to essential services and supports, promoting the flexibility and ease in carrying out a healthy lifestyle;

. . .

- 3. Social housing, such as a group home, is typically directed towards designated Primary Settlements Areas to ensure residents live close to essential services and supports, promoting the flexibility and ease in carrying out a healthy lifestyle. However, staff also recognize that a wide variety of housing types, including social and special needs housing, is very needed in the community. Staff request additional information, such as a letter or planning justification brief, be provided to support a group home in a rural setting.
- 4. Staff note that no servicing details were provided with the application materials. Should the proposed residence generate more than 10,000 L of sewage per day, the individual private sewage treatment and sewage disposal system servicing must be designed in accordance the MECP Design Guidelines for Sewage Works and apply for and receive approval under the Ontario Water Resources Act. Should the proposed residence generate more than 4,500 L of effluent, a servicing options report and hydrogeological report is required, per O. Reg. 545/06. Staff request that additional clarity is provided regarding proposed servicing. Additional comments regarding servicing should also be received from municipal staff.

Ecology Comments

County ecology staff have reviewed the application and provide the following comments:

5. The subject property contains potential 'Habitat of Threatened or Endangered Species', 'Significant Wetlands', potential 'Fish Habitat', 'Significant Woodlands', 'Significant Wildlife Habitat', and a watercourse. Additionally, the property is considered an area that may influence Highly Vulnerable Aquifers. In reviewing the proposal, which includes the development of a group home, it is County staff's understanding that the proposed building is in the adjacent lands of the natural heritage features and will be restricted to the existing cleared area. It is

County staff's opinion that the Environmental Impact Study can be waived, provided that the development (building, septic, etc.) maintain a 30-metre setback from the PSW boundaries. County staff recommend ecological restoration through native plantings 25 metres from the water's edge to enhance the PSW feature. As the property is considered an area that may influence Highly Vulnerable Aquifers, low-impact development is recommended (e.g., permeable pavement for driveways and parking areas) as a best management practice as per 8.9.2. of the County's OP.

- 6. County staff understand a gazebo and bridge is proposed within the PSW as part of this development. New development is not permitted in the PSW, and further study is required if development in the PSW is formalized as part of the proposal. Trails are considered acceptable in the PSW, provided they meet the following criteria:
 - The proposed works are to be located entirely on the subject property;
 - The path is at grade;
 - No significant amount of excavation, clearing, etc. is required (e.g., no more than 10 trees to be cleared/removed, or over 24 cubic metrics of excavation required)
 - The path will not exceed a width of 1.2 meters;
 - No other structures are proposed related to the landscaping;
 - There will only be one route per property; and
 - The proposed trail does not impact neighbouring properties (if so, landowner permission is required).
- 7. Please note it is the responsibility of the applicant to ensure the Endangered and Threatened Species policy in the PPS has been appropriately addressed. Please contact the Ministry of Environment, Conservation and Parks (MECP) at SAROntario@ontario.ca for information on endangered and threatened species. If you have any questions or concerns regarding the above, please reach out to ecology@grey.ca.

<u>Transportation Comments</u>

County transportation staff have reviewed the application and provide the following comments:

- 8. No TS issue for zoning.
- **9.** Issues to be addressed in future site plan application:
 - Proposed building to maintain 75ft setback from County ROW centre line
 - Commercial entrance permit is required

- A 0.3m reserve along the frontage of the County road may be requested
- 10. Further to the above comments, planning staff understand that the proposed development would contain fewer than 10 residential units. As such, Site Plan Control may not be applicable. Further comments should be received from municipal staff.

Summary

Staff acknowledge that the proposed development would provide a much-needed housing type in the community. Nonetheless, staff recommend that the application be deferred to provide additional information and clarity regarding proposed use and development. Staff request that the following information be provided:

- Additional clarity regarding the type of land use requested (i.e. a residential use with an accessory resource-based recreation use, an institutional use, a residential use, etc.) and additional information to support a group home in a rural setting, preferably by way of a planning justification letter/brief.
- A planning justification letter/brief detailing how the proposed development meets the criteria described in Section 5.4.2(8), if required.
- A detailed site plan showing the location of the proposed development and associated servicing, entrance, site circulation, any proposed trails and/or outdoor amenity space, the PSW and Hazard boundary and setback distances, the 23m required setback from the centreline of Grey Road 14, and any other details as required to illustrate the proposed development.
- MDS calculations, if required.
- Details related to site servicing, including a Servicing Options Report, to ensure that the development can be adequately serviced on private servicing, including confirmation regarding septic capacity and well-water availability (i.e. that D-5-4 and D-5-5 policies can be adequately addressed), if required.

The County requests notice of any decision rendered with respect to this file.

If you wish to discuss this matter further, please contact me.

Yours Truly,

Cassondra Dillman

Intermediate Planner 548 877 0853 Cassondra.dillman@grey.ca www.grey.ca

Township of Southgate

185667 Grey County Road 9, Dundalk, ON NOC 1B0

Jim Ellis,

Public Works Manager / Risk Management Official

jellis@southgate.ca

Public Works Department

Date: October 31, 2024

File No.: C25-24

Can a safe access be provided? Yes ⊠ No □

Road Drainage Concern: None

Road Standard: Grey County jurisdiction

Road Widening Necessary? Yes □ No ⊠

Entrance Requirements: Grey County jurisdiction

Load Restricted Road:

Yes ⊠No □

Phone: 519-923-2110 ext. 250

Toll Free: 1-888-560-6607

Fax: 519-923-9262

Cell: 519-378-3777

Comments:

Risk Management Office

Property is located in a Well Head Protection Area:

- □ WHPA "A"
- □ WHPA "B"
- □ WHPA "C"
- □ WHPA "D"
- Not Applicable

Comments:

Signed:_____

Jim Ellis, Publid Works Manager / Risk Management Official





SENT ELECTRONICALLY ONLY: emilne@southgate.ca

October 28, 2024

Township of Southgate 185667 Grey Road 9 RR 1 Dundalk, Ontario NOC 1B0

ATTENTION: Elisha Milne, Legislative and Planning Coordinator

Dear Ms. Milne,

RE: C25-24 (Sagheer Ahmad)

Unassigned civic address, Grey Road 14

Roll No.: 420709000108180 Part Lot 12 Concession 5

Geographic Township of Proton

Township of Southgate

Saugeen Valley Conservation Authority (SVCA) staff has reviewed the above-noted proposal as per our delegated responsibility from the Province to represent provincial interests regarding natural hazards identified in Section 3 of the Provincial Planning Statement (PPS, 2024) and as a regulatory authority under Ontario Regulation 41/24 (SVCA's Prohibited Activities, Exemptions and Permits Regulation). SVCA staff has also provided comments as per our Memorandum of Agreement (MOA) with the Township of Southgate representing natural hazards. The application has also been reviewed through our role as a public body under the Planning Act as per our CA Member approved Environmental Planning and Regulations Policies Manual, amended October 16, 2018. Finally, we have screened the application to determine the applicability of the Saugeen, Grey Sauble, Northern Bruce Peninsula Source Protection Plan, prepared under the Clean Water Act, 2006.

Purpose

The purpose of the application for rezoning is to allow a Recreation Community Care Centre for individuals with disabilities along with a proposed residence as a Group Home on the subject lands.

Background

As part of the pre-consultation process, SVCA provided comments and mapping (attached for reference) dated December 8, 2023.



Township of Southgate C25-24 (Sagheer Ahmad) October 28, 2024 Page 2 of 3

Recommendation

The application is generally acceptable to SVCA staff.

Delegated Responsibility and Advisory Comments -Natural Hazards

The natural hazard features of concern on the property appear to include a tributary of the South Saugeen River, wetlands/swamps, and any floodplain associated with the watercourse and swamps.

The Hazard Lands and Wetlands designations as shown in Schedule A of the Grey County OP and Schedule A of the Southgate OP, and the Environmental Protection (EP) zone and Wetland (W) zone as shown in the Township of Southgate Zoning By-Law, generally matched SVCA Hazardous Land mapping for the property.

Provincial Planning Statement – Section 5.2

Section 5.2 of the PPS, 2024 states in part that development shall generally be directed to areas outside of hazardous lands and hazardous sites. Based on the plan submitted with the application, it is the opinion of SVCA staff that the application appears to be consistent with Section 5.2 of the PPS, 2024.

Township of Southgate Official Plan and Grey County Official Plan

Section 5.5.2 of the Southgate OP and Section 7.2.3 of the Grey County OP state in part that buildings and structures are generally not permitted in the Hazard Lands land use type. Based on the plan submitted with the application it is the opinion of SVCA staff that the application appears to be consistent with the natural hazard policies of the Southgate OP and the Grey County OP.

Drinking Water Source Protection

The property appears to SVCA staff to not be located within an area that is subject to the local Drinking Water Source Protection Plan.

SVCA Regulation 41/24

SVCA staff has reviewed the proposal as per our responsibilities as a regulatory authority under Ontario Regulation 41/24 (SVCA's Prohibited Activities, Exemptions and Permits Regulation). This regulation, made under Section 28 of the Conservation Authorities Act, enables SVCA to regulate development in or adjacent to river or stream valleys, Great Lakes and inland lake shorelines, watercourses, hazardous lands and wetlands. Subject to the CA Act, development taking place on or adjacent to these lands may require permission from SVCA to confirm that the control of flooding, erosion, dynamic beaches, or unstable soil or bedrock are not affected. SVCA also regulates the alteration to or interference in any way with a watercourse or wetland.

The western area of the property is within the SVCA Approximate Screening Area associated with the SVCA's Prohibited Activities, Exemptions and Permits Regulation (Ontario Regulation 41/24). This Regulation is in accordance with Section 28 of the *Conservation Authorities Act* R.S.O, 1990, Chap. C. 27, and requires that a person obtain the written permission of the SVCA prior to any "development" within a Regulated Area or alteration to a wetland or watercourse.

Township of Southgate C25-24 (Sagheer Ahmad) October 28, 2024 Page 3 of 3

For this property, the SVCA Approximate Screening Area includes the watercourse, and wetlands/swamp, and any floodplain associated with the watercourse and wetlands/swamps, and an offset distance from these features.

To determine where the SVCA Approximate Screening Area is located associated with our Regulation on the property, please refer to the SVCA's online mapping program, available via the SVCA's website at http://eprweb.svca.on.ca. Should you require assistance, please contact our office directly.

Permission for Development or Alteration

If development or alteration including construction, reconstruction, conversion, grading, filling or excavation, including agricultural tile drainage, is proposed within the SVCA Approximate Screening Area, associated with our Regulation on the property, the SVCA should be contacted, as permission may be required.

Based on the plan submitted with the application, development is proposed within the SVCA Approximate Screening Area, and will require a SVCA permit. To obtain an SVCA permit, the following will be required:

- 1. updated site plan showing the location of all buildings and structures, decks, trails, maximum area of site/ground disturbance, including location of sewage disposal system, and distance to lot lines,
- 2. design/construction drawings showing cross-section and exterior openings.
- 3. SVCA application for permit form, and
- 4. SVCA permit application fee.

Summary

SVCA staff has reviewed this proposal in accordance with our MOA with the Township of Southgate, and as per our mandated responsibilities for natural hazard management, including our regulatory role under the *Conservation Authorities Act*.

Given the above comments, it is the opinion of the SVCA staff that:

- 1) Consistency with Section 5.2, Natural Hazard policies of the PPS has been demonstrated.
- 2) Consistency with Grey County OP and Township of Southgate policies for natural hazards has been demonstrated.

Please inform this office of any decision made by the Township of Southgate with regard to the proposal. Should you have any questions, please contact the undersigned.

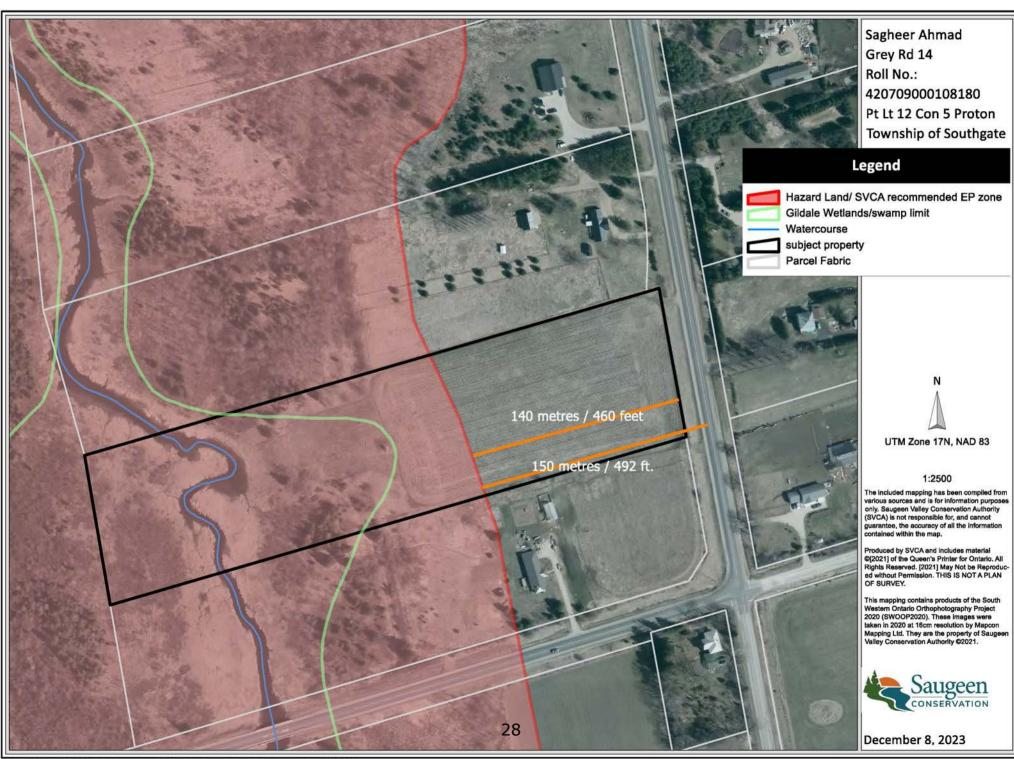
Sincerely,

Michael Oberle Environmental Planning Coordinator Saugeen Conservation MO/

Enclosures: SVCA comments and mapping dated December 8, 2023

cc: Barbara Dobreen, Authority Member, SVCA (via email)

Sagheer Ahmad, owner (via email)



From: Elisha Milne
To: Elisha Milne

Subject: Public Meeting – November 27, 2024 @ 1pm

Date: November 15, 2024 1:50:29 PM

From: Deborah Cochrane

Sent: Friday, November 15, 2024 12:58 PM **To:** Lindsey Green < lgreen@southgate.ca>

Subject: Public Meeting - November 27, 2024 @ 1pm

Hello Ms. Green,

I am writing today concerning the upcoming public meeting regarding a zoning by-law amendment application submitted by Sagheer Ahmad, scheduled for November 27, 2024.

I have several concerns about this application because of the sheer size and suitability of the proposed building in the area.

I am also concerned that the designated use of my property, which borders are well within 450 meters of the applicant's property, will be affected if this application is successful.

I originally purchased my property in 1989 – a 100 acre parcel of vacant land. In 2003, I obtained a severance selling the south 60 acres to my neighbour Arend Flinkert, reducing my property size to 40 acres. With that severance, my property is still permitted to keep a limited number of livestock, as written into the approval. Although I do not currently keep livestock on my property, I do not want to forfeit my option to do so in the future, should this amendment be

I am also concerned that the huge size of the proposed building will make a significant footprint on the site and the surrounding area and residents. The site itself is located in a natural wetland area and it is very questionable that the proposed building would be compatible with best practices for natural wetland conservancy. The proposed plan does not indicate allotment for parking areas on the site. Such a large structure suggests that there will be a significant increase on the local traffic patterns of people and cars, adding to the current volume of cars, trucks, farm equipment and horse and buggy commuters.

I respectfully submit my opposition to this proposal.

Sincerely,

approved.

Deborah Cochrane



From:
To: Elisha Miln

Subject: Re: Township of Southgate - Link to Zoning By-law Amendment Application C25-24

Date: October 31, 2024 3:10:50 PM

Attachments: image001.png

image002.png image003.png

Good Afternoon Elisha,

Thank you for the files. I am highly opposed to this proposed Zoning By-law Amendment. That is a very huge large structure with a height to be determined! It does not fit within the existing residential neighborhood. What are the disabilities, physical, mental. Will there be protection for the surrounding neighbours. Light pollution, property values. I could go on.

Regards,

Rebecca Baker

From: Elisha Milne <emilne@southgate.ca>

Sent: October 31, 2024 1:35 PM

To:

Subject: Township of Southgate - Link to Zoning By-law Amendment Application C25-24

Good afternoon,

Further to our telephone conversation, please see the link for application C25-24 below:

https://www.southgate.ca/en/municipal-services/planning-applications-public-notices.aspx#C25-24-Sagheer-Ahmad

Thank you,

Elisha Milne

Legislative & Planning Coordinator

Township of Southgate

■ 185667 Grey County Rd. 9, Dundalk, ON NOC 1B0

519-923-2110 ext. 232|Fax 519-923-9262

emilne@southgate.ca | www.southgate.ca









Dear Neighbours,

November 05,2024

We need your Help!

Please take the time to look at the documents enclosed. If allowed to proceed, this will be a very large structure at almost 29,000 square feet, two stories, height to be determined! There are many errors and inconsistencies in the application and a great deal of concerns about this build that will be outlined in the petition, draft copies attached.

Rebecca Baker and Wendy Bos will be going door to door on November 9th to collect signatures on a petition against the passing of this Proposed Zoning By-Law Amendment.

Please contact Rebecca, if we will be unable to obtain your signature on Saturday, November 9th, 2024, to make a signing arrangement.



Thank you for your consideration in this very important matter, it is greatly appreciated!

File: C25-24 November 4,2024

Concerns

- How many people will be staying at this facility at any given time, individuals with disabilities and group home residence

- How will sewage be handled
- How does or will this effect the South Saugeen River (creek), environmentally protected lands and the Provincially Significant Wetlands
- Property Value decrease
- Reduced agricultural land
- What type of disabilities, physical, mental, what protection will be offered/given to the neighbourhood
- In case of a flood, how are the disabled to be protected
- Light pollution
- Noise pollution
- Traffic volume
- Parking
- Destroying the nature of the environment and existing neighbourhood community. Does not fit into the context of the area
- No infrastructure- Parks, stores, enrichment nearby
- Truck traffic, safety
- Crime, emergencies, response time of police and fire services
- Water supply, drilled well, affect on neighbouring properties wells
- Building too close to the hazard line

Zoning amendment discrepancies C25-24

November 4, 2024

It says no livestock within 450 meters...there are multiple neighbors with livestock within that 450 meters (see images). The image shows only 398 m to a large livestock operation

#11 contradicts 27

#12 they only marked off wetlands and food plain, and how can you have flood plain without having streams, water resources, fisheries. It is also wooded area, heritage land, crop land and ANSI

13 it's not rural it's currently being farmed so it's agriculture

18 yes it will remove employment, i.e. cash crop

25 storm management ... a ditch for 29000 square feet????

Sewage waste will always flow downhill to the creek

What amount of tile, drainage/ runs will support this facility

27 where is the sketch plan with easement or right off way, restrictions, covenants, or other agreements ...why did you answer yes to it?

31 no documents supporting environmental impact, hydrologic, traffic study, market area study, storm water management report?

Schedule A

Why fill Schedule A If no livestock within 450 m?

Cash crop is not marked off, when is clearly being farmed currently and has been for the last 20 plus years.

- ii) the land is an employment for a farmer currently, so it's not stopped farming
- iii) no total numbers of farms left land
- iv) no total number of tillable lands
- ix) yes, there are barns within 450 m of the property, once again no sketch
- x) beef farms and other livestock farms on these other properties

File Number C25-24 Sagheer Ahmad



The Corporation of the Township of Southgate Notice of Public Meeting and Complete application Concerning a Proposed Zoning By-law Amendment

Take Notice that the Council of the Corporation of the Township of Southgate has received a complete application for a Zoning By-law Amendment and is notifying the public pursuant to Section 34 of the Planning Act, R.S.O. 1990, as amended. Council will hold an **electronic public meeting** on:

November 27, 2024, at 1:00 PM

The Purpose of the rezoning is to allow a Recreation Community Care Centre for individuals with disabilities along with a proposed residence as a Group Home on the subject lands.

The Effect of rezoning would be to permit a Group Home as defined in the Zoning Bylaw on the subject lands within a residential dwelling in which persons with disabilities will be living with supervision consistent with their particular needs.

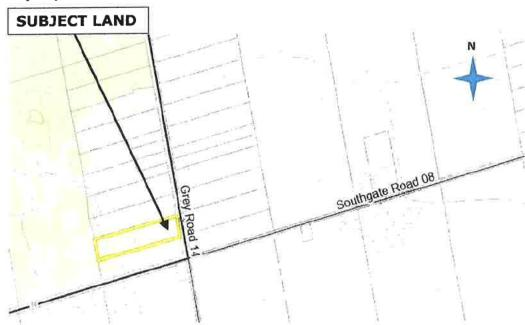
Description of the Subject Land (C25-24)

Registered Owner: Sagheer Ahmad

Legal Description: Con 5 Pt Lot 12 RP 17R186 Part 9, Geographic Township of

Proton, Township of Southgate Civic Address: None Assigned

Key Map



Please join the electronic public meeting from your computer, tablet, or smartphone https://zoom.us/j/95341385964?pwd=bDd6OTJWYStGWnRESkxORUZwL25Ddz09 You can also dial in using your phone. Phone: +1 647 374 4685 Meeting ID: 953 4138 5964 Passcode: 336403

NOTE: To speak at the meeting or join electronically, please register in advance by contacting the Clerk, Lindsey Green using the contact information below:

lgreen@southgate.ca or 519-923-2110 ext. 230

The meeting will be livestreamed on the Township YouTube Channel: https://www.youtube.com/user/SouthgateTownship

File Number C25-24 Sagheer Ahmad

Any person or public body is entitled to attend the public meeting and make written or oral submissions in support of, or in opposition to, the proposed zoning by-law amendment. Persons wishing to make an oral submission to Council at the public meeting are invited to register with the Township Clerk (see contact information below). Written comments should also be addressed to the Clerk at the address below. Please note that all submissions and the personal information contained therein will become part of the public record in their entirety and may be posted to Southgate's website.

Mandatory wording

If you wish to be notified of the decision of Township of Southgate Council on the proposed zoning by-law amendment, you must make a written request to the Clerk of the Township of Southgate, 185667 Grey Rd 9, Dundalk, ON NOC 1B0.

If a person or public body would otherwise have an ability to appeal the decision of the Township of Southgate Council to the Ontario Land Tribunal but the person or public body does not make oral submissions at a public meeting or make written submissions to the Township of Southgate before the by-law is passed, the person or public body is not entitled to appeal the decision.

If a person or public body does not make oral submissions at a public meeting or make written submissions to the Township of Southgate before the by-law is passed, the person or public body may not be added as a party to the hearing of an appeal before the Ontario Land Tribunal unless, in the opinion of the Tribunal, there are reasonable grounds to do so.

Notwithstanding the above subsection 34(19) of the Planning Act defines the parties eligible to appeal the decision to the Ontario Land Tribunal.

Additional Information and Comments

Please submit written comments to the Clerk at the address shown below. Lindsey Green, Clerk, lgreen@southgate.ca, Phone: (519) 923-2110 ext. 230 Township of Southgate 185667 Grey Rd 9, Dundalk, ON NOC 1B0

Additional information is also available for public viewing on Southgate's website at https://www.southgate.ca/en/municipal-services/planning-applications-public-notices.aspx#C25-24-Sagheer-Ahmad at the Township of Southgate Administration Office during normal business hours, or by contacting the Municipal Planner at 519-923-2110 ext. 235. Please quote file: **C25-24.**

Dated at the Township of Southgate, this 25th day of October 2024.

2



180 **.**g

The corporation of The Township of Southgate

Application for planning amendment Official plan and zoning by-law

** Pre-consultation is required with the Township before any zoning or official plan amendment applications will be accepted (By-law 66-2012)**

emonument applications will be	accept	cea (o)	HEAT WIT	00-2012	
ructions:				For office use only	
Please check all applicable boxes and answapplicable questions	wer all	1	en	o: C25-24	1
All measurements MUST be in metric units		- 8	File r	Consult Date: AMI. 202	n.
(Imperial Units will not be accepted)	3.	- 1	Date	received P vo 20 202	瀆
Additional information may be attached if	necessa	arv I	Date	received: Aug 20, 202 accepted 20135, 202	31
Incomplete applications will be returned			Acce	pted by:	7
The Township reserves the right to ask for	r more	- 1	Roll a	# 42 07 15 00 00 1 0F15	30
information or darification pertaining to th	nis		Cons	ervation authority fee	~
application at a later time	6		requi	red: SVCA ·	1
Further Information is on the last two page reference	es for y	our	Othe	r Information:	1
Applications are not accepted without the	require	a I		**************************************	.1
fees	-				-
All applications for zoning by-law amendm	ent or	- 1			_
Official Plan Amendment must		_ L			
Durmanat to any conservation of the fall of	C				
Pursuant to one or more of the following Planning Act, as amended, I/we submit a	Section	ns 22, 3	34, 36	, and/or 39 of the	
The substitute of the substitute of the substitute of	iii abbiii	Cadon	OF: (0	neck appropriate box)	-
Amendment to the Official Plan	Minor	\$1,62	5.00	application fee plus	
ľ.		\$2,00	0.00	contingency fee	1
	Major			application fee plus	1
	armani.			contingency fee	1
*contingency fee required for all Official PI	an Ame	ndmen	t app	lications	-
Amendment to the Zoning By-law		\$1,300	3:00	pplication fee \$2900	.60
1		\$2,160	5.00 i	application fee	
*contingency fee required only for comple	Major	\$2,500	0.00	contingency fee	8
Removal of a Holding Provision		\$542.	00 ap	plication fee	
with a related Site Plan Application	or	\$542,	00 ap	plication fee	-
☐ Temporary Use By-Law Amendmen	nt			application fee plus	1
				reement fee plus	1
Other Required Fees:		\$2,50	0.00	contingency fee	
☐ Public Notice Sign Fee		\$111 :	.AA	\$149,00	7
	_	4141	-	*148,50	-
Conservation Authority Fees	CLACA				
		\$260.			1
				y for details	1
Grey County Review Fee			irecti	y for details 400.∞	
Note on fees:	GRCA	Call d	irecti \$	4∞∞	4:3306
Note on fees: The application fees were adopted and app	GRCA proved t	Call d	irecti \$	U00. ∞ waship of Southmate's	\$370G
Note on fees: The application fees were adopted and applees and charges By-law. All required applichedue made payable to the Township of Soi	GRCA proved to ication for	under the	the To	wnship of Southgate's paid in cash or by	\$370S
Note on fees: The application fees were adopted and applees and charges By-law. All required applicheque made payable to the Township of Solution submission. In the event that all fees are no	GRCA proved to ication for	under the	the To	wnship of Southgate's paid in cash or by	\$3709
Note on fees: The application fees were adopted and applees and charges By-law. All required applichedue made payable to the Township of Soi	GRCA proved to ication for	under the	the To	wnship of Southgate's paid in cash or by	\$3709
Note on fees: The application fees were adopted and applees and charges By-law. All required applicheque made payable to the Township of Sol submission. In the event that all fees are no application shall be deemed incomplete. Contingency fees will be utilized to cover cos	GRCA proved to location fouthgate bt paid in	Call dunder the same at the to full at	the To	wnship of Southgate's paid in cash or by f application ime of submission, the	\$:3 70 5
Note on fees: The application fees were adopted and applees and charges By-law. All required applicheque made payable to the Township of Soi submission. In the event that all fees are no application shall be deemed incomplete. Contingency fees will be utilized to cover cos deemed necessary by the Township of South	GRCA proved to lication for the paid in t	Call dunder the seas sha at the ten full at th	the To	wnship of Southgate's paid in cash or by of application ime of submission, the is application when all consultants and legal	\$3708
Note on fees: The application fees were adopted and application fees were adopted and applices and charges By-law. All required application and payable to the Township of Solution State of the Event that all fees are no application shall be deemed incomplete. Contingency fees will be utilized to cover cost deemed necessary by the Township of South advice. Any portion of the contingency fee no	oroved to cation for the paid in the cation for the paid in the cation for the ca	Call dunder the session at the ton full at the ten full at the	the To	with the review and	\$3708
Note on fees: The application fees were adopted and applices and charges By-law. All required appliched and application and payable to the Township of Sot submission. In the event that all fees are no application shall be deemed incomplete. Contingency fees will be utilized to cover cos deemed necessary by the Township of South advice. Any portion of the contingency fee no completion of an application will be returned.	GRCA proved to traction for the paid in t	Call dunder the sha at the to full at the ten	the To	wnship of Southgate's paid in cash or by of application ime of submission, the is application when all consultants and legal with the review and granges to pay any	\$3708
Note on fees: ' The application fees were adopted and applices and charges By-law. All required applicheque made payable to the Township of Solution submission. In the event that all fees are no application shall be deemed incomplete. Contingency fees will be utilized to cover cost deemed necessary by the Township of South advice. Any portion of the contingency fee no completion of an application will be returned additional costs and expenses beyond the initial solution in the costs and expenses beyond the initial solution is application will be returned.	GRCA proved to cation for uthgate at paid in the cation of the cation o	Call dunder the sha at the to full at the ten	the To	wnship of Southgate's said in cash or by of application me of submission, the is application when all consultants and legal with the review and er agrees to pay any which shall he	\$3709
Note on fees: The application fees were adopted and application fees mere adopted and applices and charges By-law. All required applicheque made payable to the Township of Solution Shall be deemed incomplete. Contingency fees will be utilized to cover cost deemed necessary by the Township of South advice. Any portion of the contingency fee no completion of an application will be returned additional costs and expenses beyond the indetermined by staff of the Corporation of the	GRCA proved to cation for ultipate to paid in ts associate gate, i.e. to used i. The ap tial cont Towns!	Call dunder the same at the to full at the to full at the to full at the top f	the To	wnship of Southgate's said in cash or by of application me of submission, the is application when all consultants and legal with the review and er agrees to pay any which shall he	\$3709
Note on fees: The application fees were adopted and applices and charges By-law. All required appliched and applices and charges By-law. All required appliched and appliched and appliched and application. In the event that all fees are no application shall be deemed incomplete. Contingency fees will be utilized to cover cos deemed necessary by the Township of South advice. Any portion of the contingency fee no completion of an application will be returned, additional costs and expenses beyond the initial determined by staff of the Corporation of the amount of the initial contingency fee taken is	oroved to cation for the paid in the paid	Call dunder ties sha at the to full at the ton	the To	with the review and event the little to the little little to the little little to the little	\$3709
Note on fees: The application fees were adopted and application fees mere adopted and applices and charges By-law. All required applicheque made payable to the Township of Solution Shall be deemed incomplete. Contingency fees will be utilized to cover cost deemed necessary by the Township of South advice. Any portion of the contingency fee no completion of an application will be returned additional costs and expenses beyond the indetermined by staff of the Corporation of the	oroved to location for unique set paid in the appointment of the appoi	Call dunder these sha at the ten full at the t	the To	wonship of Southgate's baid in cash or by a application ime of submission, the is application when all consultants and legal with the review and er agrees to pay any which shall be ate in the event that the	\$3708

37			

	Owner/Agent/Application information be completed by the applicant
1.	Name of registered owner: Segheer Ahmad
	Mailing address:
	Phone#: (H) (B)
	Email Address:
2.	Name of applicant: Sagheer Ahmad
-	Mailing address:
	Phone#:Ernail:
	Applicant's Relationship to Subject Lands:
	☑ Registered Property Owner
	☐ Holder of Option to Purchase Subject Lands
	☐ Signing Officer of Corporation
	C) Other (Specify)
	U Other (Specity)
	Phone#:Email:
5.	Send all correspondence to (choose only one): Applicant Agent Preferred Method of communication: Phone Properties or encumbrances, in respect to the subject lands:
5. 6.	Send all correspondence to (choose only one): Applicant Agent Preferred Method of communication: Phone Prostal Mail
5. 6.	Send all correspondence to (choose only one): Applicant Agent Preferred Method of communication: Phone Preferred Method of communication: Proferred Method of communicatio
5. 6.	Send all correspondence to (choose only one): Applicant Agent Preferred Method of communication: Phone Preferred Method of communication: Phone Preferred Method of communication: Phone Preferred Method of communication: Property of the subject lands:
5. 6. M. Ph	Send all correspondence to (choose only one): Applicant Agent Preferred Method of communication: Phone Preferred Method of communication: Preferred Method of communication: Pert B The subject tends Location of subject property (former municipality):
5. 6. M. Pl	Send all correspondence to (choose only one): Applicant Agent Preferred Method of communication: Phone email Postal Mail Name any mortgages, charges or encumbrances, in respect to the subject lands: alling Address: pert B The subject lands
5. 6. M. Pi	Send all correspondence to (choose only one): Preferred Method of communication: Phone Preferred Method of communication: Phone Phone Preferred Method of communication: Preferred Met
5. 6. M. Pi	Send all correspondence to (choose only one): Preferred Method of communication: Phone email Postal Mail Name any mortgages, charges or encumbrances, in respect to the subject lands: alling Address: Part B The subject tands Location of subject property (former municipality): Township of Egremont Township of Proton Village of Dundal
5. 6. M. Pi	Send all correspondence to (choose only one): Preferred Method of communication: Phone Preferred Method of communication: Phone Preferred Method of communication: Phone Pent B The subject tands Location of subject property (former municipality): Township of Egremont Township of Proton Village of Dundal pad/street and number: Preferred Method of communication: Preferred Method of communication: Provide B The subject tands Location of subject property (former municipality): Township of Egremont Township of Proton Village of Dundal Preferred Method of communication: Provide B The subject tands Concession 5
5. 6. M. Pi 7. C. R. T. L.	Send all correspondence to (choose only one): Preferred Method of communication: Phone Preferred Method of communication: Provided Pr
5. 6. M. Pi	Send all correspondence to (choose only one): Preferred Method of communication: Phone Preferred Method of communication: Provided Pr

2(Page

9.	Dimensions of subject property:		N.	
	frontage 100.58 m depth_3	399.01	m area 39788.06 / 3.97 sq m	n/ha
10.	Description of the area affected	by this applic	ation if only a portion of the entire	e
	property Front Quarter of Property	(14557.43 s	q.m / 1.45 ha)	
36				
11.	Abutting and nearby lands uses			
5)) Interest in abutting lands - doe	s the owner	or applicant of the subject lands o	wn
or h	ave a legal interest in any lands	abutting the	subject lands? Yes 🔾 No 🗸	
If ye	es, describe to what extent			
(t) Use of abutting and nearby lan	ds - describe	the present use on all properties	
at	outting and opposite the subject i	ands.		
Nort	h Residential	East	Residential	
Sout	h Residential	West	Residential	
(0	Agricultural livestock operations	i		
	f an existing livestock operation	is located wil	thin 450 metres of the subject lan	de.
			ate size of livestock barns (as per	
The state of the s	tional Requirements 20, (b) requ			
12.	Environmental Constraints			
	Indicate whether any of the f subject lands:	ollowing env	vironmental constraints apply to	
	Wetlands Floodplains	_	Specialty Crop Lands SI's (areas of natural or scientific	
	Streams, Ravines and Lakes	_	Interest) Aggregate Resources	
Wood	Water Resources ed Areas & Forest Management	_	Thin Overburden	
	sheries, Wildlife & Environment	-	Solid Waste Management Sewage Treatment Plant	_
	Heritage Resources		<u>.</u>	_
13.	Official Plan			
	Indicate the current Official Plan	Designation:		
	Neighbourhood Area		Agriculture	
	Downtown Commercial		Rural	
	Arterial Commercial		Inland Lakes	
	Industrial 🔾	Space !	Extensive Industrial/Commercial	<u>-</u>
	Public Space Special Policy Area		Hazard Lands	Ø
	Special Policy Area Mater Open Space		Wetlands	
	Village Community		Mineral Aggregate Extraction	J
14.	Zoning By-law			
	Present zoning Residential Type	6 Zone (R6)		
	Requested zoning Recreational C	Commercial Zo	one (C5)	

Specific proposed use(s) of subject property that this amendment would	
authorize: (provide a sketch showing locations and approximate size for each	
building or structure)	
Residential Use with a Community Recreational Care Centre . (Crach Home))
For Official Plan Amendment Applications Only: .4.	
 Please answer the following about this proposed Official Plan Amendment: 	
Does this application change or replace a designation in the Official Plan?	
Changes ☐ Replaces ☐	
 Is this application to implement an alteration to the boundary of an area of 	
17. Is this application to implement an alteration to the bostos, you	
settlement or to implement a new area of settlement?	
Yes No C if yes, please provide the details of the official plan or the official plan amendment	
hat deals with this matter.	
18. Does this application propose to remove land from an area of employment?	
Yes No Q	
If yes, please provide the details of the official plan or official plan amendment that	
deals with this matter.	
19. Is the application being submitted in conjunction with a proposed County Official	
Plan Amendment?	
If yes, please provide the details of the official plan or official plan amendment that	
deals with this matter.	
ype of building/structure	
etbacks:	
ont lot line rear lot line	
de lot line	
ullding/structure:	

height	dimensions /	floor area	
	e the existing building(s) or structure(s) on ted:	n the subject land	were
	time that the existing uses of the subject	land have continue	ed:
	se is residential, indicate proximity of subj		
3. Specific reasonshould be atta	n(s) for requesting amendment(s), if not sached:	sufficient space, a	cover lette
Yes 🗆 No	ct fand ever been the subject of a Zoning Unknown U and if known, specify the file number and		
	and the state of t	заказ от те арри	uauon:
	Servicing for subject lar	id1365	W/H T S
	disting or proposed for subject lands:		
type of acce		existing	propose
	ovincial highway		
	ınıcipal road, maintained year round		_
mu	nicipal road, seasonally maintained	-	
	er public road		
	Grey County Road 14		
rig	ht of way available		
please specify			
	ter access available	35	
Describe the p	parking and docking facilities and the appr	roximate distance d	of these
type of wate	r supply	existing	ргорозе
mu	nicipally operated piped water system		
v priv	vately owned/operated individual well		
	ately owned/operated communal well		
lske	or other water body		
please specify			
please specify		-	
	er means		
oth	er means	existing	proposed
oth please specify type of storm sto	er means n water management rm drainage sewer pipe	existing	proposed
oth please specify	er means n water management rm drainage sewer pipe	existing	proposed
oth please specify type of storm sto	er means n water management rm drainage sewer pipe ch	existing	proposed

	existing	pro
type of sewage disposal	existing	pro
municipally operated sanitary sewers		
privately owned/operated individual septic		
privately owned/operated communal septic		_
privy		
other means		-
please specify		
Is there an approved Site Plan and/or a Site Plan Controlling portion of the subject lands? Yes No V Yes, has an amendment to the Site Plan and/or Agreem Yes No V Are there any easements, rights-of-way, restrictions, covering the subject lands? (if yes, descriptions applicable Site Plan if applicable.) Yes No V Part C	nent been appl	led for
The proposal		
28. Describe the nature and extent of the relief applied fi the subject lands. Proposal to re-zone the subject land from R8 to C5 to allow a Residential hom		
28. Describe the nature and extent of the relief applied f		
28. Describe the nature and extent of the relief applied fi the subject lands. Proposal to re-zone the subject land from R8 to C5 to allow a Residential hom		
28. Describe the nature and extent of the relief applied fi the subject lands. Proposal to re-zone the subject land from R8 to C5 to allow a Residential hom		
28. Describe the nature and extent of the relief applied fi the subject lands. Proposal to re-zone the subject land from R8 to C5 to allow a Residential hom		
28. Describe the nature and extent of the relief applied in the subject lands. Proposal to re-zone the subject land from R8 to C5 to allow a Residential nome Care Centre for individuals with disabilities.		
28. Describe the nature and extent of the relief applied in the subject lands. Proposal to re-zone the subject land from R6 to C5 to allow a Residential nome. Care Centre for individuals with disabilities. 29. Describe the reasons for the proposed amendment(s). Current Zoning By-Law does not allow the proposed uses of the subject land. 30. Describe the timing of the proposed development, incl.	e to have a Rocreation	
28. Describe the nature and extent of the relief applied in the subject lands. Proposal to re-zone the subject land from R6 to C5 to allow a Residential home. Care Centre for individuals with disabilities. 29. Describe the reasons for the proposed amendment(s). Current Zoning By-Law does not allow the proposed uses of the subject land.	e to have a Rocreation	
28. Describe the nature and extent of the relief applied in the subject lands. Proposal to re-zone the subject land from R6 to C5 to allow a Residential nome. Care Centre for individuals with disabilities. 29. Describe the reasons for the proposed amendment(s). Current Zoning By-Law does not allow the proposed uses of the subject land. 30. Describe the timing of the proposed development, incl.	e to have a Rocreation	
28. Describe the nature and extent of the relief applied in the subject lands. Proposal to re-zone the subject land from R8 to C5 to allow a Residential nom Care Centre for individuals with disabilities. 29. Describe the reasons for the proposed amendment(s). Current Zoning By-Law does not allow the proposed uses of the subject land. 30. Describe the timing of the proposed development, incl. Not Yel Determined.	to have a Rocreation	Cornel Cor
28. Describe the nature and extent of the relief applied in the subject lands. Proposal to re-zone the subject land from R6 to C5 to allow a Residential nome Care Centre for individuals with disabilities. 29. Describe the reasons for the proposed amendment(s). Current Zoning By-Law does not allow the proposed uses of the subject land. 30. Describe the timing of the proposed development, incl. Not Yel Determined.	uding phasing.	irolog

9)-04	
Part D Statement of compliance	
 Is this application consistent with the policy statem 3(1) of the Planning Act? Yes ☑ No ☐ 	ents issued under subsect
33. Is the subject land within an area of land designate or plans?	ed under any provincial pla
Yes 🗓 No 🖸	
If yes, explain how the application conforms with or doc applicable provincial plan or plans.	es not conflict with the
Additional requirements 34. Supplementary and support material to accompany ap	olication, where applicable
a) a survey of the property prepared by an Ontario	Land Surveyor indicating
topographical contours and other natural and as	tificial features such as
existing buildings and their uses, railways, high	ways, pipelines, ditches,
swamps, watercourses, drainage, and wooded a	oreas within or adjacent to
the subject land. This survey should dearly indi- subject of the amendment.	cate the land which is the
OR	
b) a sketch drawn to scale showing the following:	
1) Boundaries and dimensions of the subject is	and.
Location, size and type of all existing and p	roposed buildings and
structures on the subject land, indicating the or structures from the front yard lot line, re	e distance of the building
yard lot lines.	er yerd loc line and the si
Approximate location of all natural and artif	icial features on the subje
land and on land that is adjacent to the sub	piect land that, in the
opinion of the applicant, may affect the app	lication. Examples include
buildings, railways, roads, watercourses, dr	ainage ditch, river or
stream banks, wetlands, wooded areas, we 4) Current use(s) on land that is adjacent to ti	is and septic tanks.
Location, width and name of any roads with	in or abutting the subject
land, indicating whether it is an unopened r traveled road, a private road or a right of w	oad allowance, a public
If access to the subject land is by water onl	y, the location of the
parking and docking facilities to be used.	and the multiple to the of
 Location and nature of any easement affecting North Arrow 	ig the subject land.

Other Information

rate page:	ing the applica	tion? It so, expir	useful to the mun ain below or attach	on a
IGE Poge.				

Part E Authorization and affidavit

36. Owner's Consent (Freedom of Information):	
in accordance with the provision of the Planning Act, dunicipality to provide public access to all development ap documentation.	it is the policy of plications and support
n submitting this development application and supporting (documents I (we),
Sagheer Ahmad and	
Name of Owner(s)	1, 1
hereby acknowledge the above-noted and provide my (our with the provisions of the Municipal Freedom of Inform Privacy Act, that the information on this application documentation provided by myself, my agents, consultants commenting letters of reports issued by the municipality at will be part of the public record and will also be available to	nation and Protection n and any support and solicitors, as well nd other review agency
-	2024-07-20
Signature of Conner	date
Signature of Owner	date
(we), Sagheer Ahmad and Name of Owner(s)	
(we), Sagheer Ahmadand Name of Owner(s) ereby authorize_Dilpreet Singh & Rafael Martins (RDA Designs)	
(we), Sagheer Ahmad and	2024-07-20
(we), Sagheer Ahmad and	
(we), Sagheer Ahmad Name of Owner(s) ereby authorize Dipreet Singh & Rafael Martins (RDA Designs) ur agent(s) for the purpose of this application.	2024-07-20
(we), Sagheer Ahmad	2024-07-20 date
(we), Sagheer Ahmad Name of Owner(s) ereby authorize Dilpreet Singh & Rafael Martins (RDA Designs) ur agent(s) for the purpose of this application. Ignature of Owner 8. Owner's Authorization for Access	2024-07-20 date
Name of Owner(s) Bereby authorizeDilpreet Singh & Rafael Martins (RDA Designs) Bur agent(s) for the purpose of this application. Bignature of Owner B. Owner's Authorization for Access	2024-07-20 date
we), Sagheer Ahmad Name of Owner(s) Pereby authorize Dilpreet Singh & Rafael Martins (RDA Designs) Pereby authorize Dilpree	date date date r upon the premises inspections of the
Name of Owner(s) ereby authorize Dilpreet Singh & Rafaet Martins (RDA Designs) ur agent(s) for the purpose of this application. Ignature of Owner 8. Owner's Authorization for Access Iwe, Sagheer Ahmad , and Name of Owner(s) ereby permit Township staff and its representatives to enteuring regular business hours for the purpose of performing object property.	date date date r upon the premises inspections of the
(we), Sagheer Ahmad and Name of Owner(s) Rereby authorize Dilpreet Singh & Rafael Martins (RDA Designs) aur agent(s) for the purpose of this application. Registure of Owner 8. Owner's Authorization for Access Five, Sagheer Ahmad , and Name of Owner(s) Rereby permit Township staff and its representatives to enteuring regular business hours for the purpose of performing ubject property.	date date date r upon the premises inspections of the
Name of Owner(s)	date date date r upon the premises inspections of the

Solamn declaration

To be completed by owner(s), agent(s), or applicant(s) having completed the application form Note: This Affidavit must be signed in the presence of a Commissioner for taking Oaths.		Series and the series of the s		
Agriculture of Commissioner etc Province of Ontmissioner etc	39.Affidavit			
Name(s) If the	To be completed by owner(s), application form	agent(s), or applicant	(s) having completed (the
Name(s) In the	Taking Oaths.		SACME S	ner for
Solemniy declare that all statements contained in this application and all the information provided is true, and I/we make this solemn declaration conscientiously obtained in the same force and effect as if made under oath and by virtue of the Canada Evidence Act. Declared before me at the: Singly of Solling in Conty of Cicy city/town/municipality This 35 day of Solling 2001 Signature of Applicant Signature of Applicant Signature of Applicant Signature of Applicant	I/ (We)	Name(s)	40	
Solemnly declare that all statements contained in this application and all the information provided is true, and I/we make this solemn declaration conscientiously believing it to be true and knowing that it is of the same force and effect as if made under oath and by virtue of the Canada Evidence Act. Declared before me at the: City/town/munisibality This 35 day of Solimbor, 2031 Signature of Applicant Signature of Applicant Signature of Applicant Signature of Ontario, for The Corporation of the Township of Solimbor	of the Search Janof	In the	of Regio	m of feel
In County region Signature of Commissioner Signature of Applicant Signature of Ontario, for The Corporation of the The Corporation of the Corpo	cit//town/municipa	lity	county/region	· .
Signature of Commissioner Signature of Applicant Sig	information provided is true, a believing it to be true and kno under oath and by virtue of th	wing that it is of the s	ame force and effect a	
Signature of Commissioner Signature of Applicant		in Mur	ity of Grey	1
Signature of Commissioner Signature of Applicant	city/town/municipality	ΥΥ	county/region	
HMy Malyhyk, a Commissioner; etc., Province of Ontario, for The Corporation of the Tomoship of Southersts.				
Hoffy Malyhyk, a Commissioner, etc., Province of Onterio, for The Corporation of the Township of Southerst	Signature of Commissions	er —	Signature of Applic	cant
Hoffy Malyhyk, a Commissioner; etc., Province of Onterio, for The Corporation of the Township of Southerst			34911661	Alta A
Province of Ontario, for The Corporation of the Township of Southern			print name	
	Province of Ontario, for The Corn	etc., oration of	Signature of Applica	nt

Schedule "A" Supplementary Information - Agricultural Lands

Agricultural Property History on the subject parcel (I) What type offarming has been or is currently being conducted? Beef Dalry Swine Poutry Sheep Cash Crop Other (describe)
Describe in detail the size, age and feed type used for the type of farming conducted:
(I) How long have you owned the farm? Land was bought Vacant
(II) Are you actively farming the land (or – do you have the land farmed under your supervision)? ☐ Yes – For how long?
☑ No – When did you stop farming? Land is Vacant For what reason did you stop farming?
(N) Number of tillable hectares:
(v) Do you own any other farm properties?
(VI) Do you rent any other land for farming purposes? Yes No If yes, indicate locations: Lot: Concession:
Former Township: Total Hectares:
(vii) Is there a barn on the subject property?
How big is the barn?
What is the capacity of the barn, in terms of livestock?
11 Page

(xi) (xii) (xii) (xiv)	Indicate the number of tiliable hectares on other property: Indicate the size of the barn(s): Capacity of barn in terms of livestock: Manure Storage facilities on other property (see storage types listed in questioner)
(xl) (xii) (xii)	Indicate the number of tiliable hectares on other property: Indicate the size of the barn(s): Capacity of barn in terms of livestock;
(xl)	Indicate the number of tiliable hectares on other property: Indicate the size of the barn(s):
	Indicate the number of tiliable hectares on other property:
(x) W	hat type of farming has been conducted on this other property?
sketch	, these barns and distances to the subject property must be shown on the 1. The following questions must be answered for each property containing a base diess of current use.
	subject lands? ☐ Yes ☑ No
(ix)	Are there any barns on other properties within 450 meters (1,476.38 ft) of th
	outside, no cover, 18-30% DM, with uncovered liquid runoff storage
	 outside, no cover, >= 30% DM outside, no cover, 18-30% DM, with covered liquid runoff storage
	inside, bedded pack outside, covered
	Soild
	Outside, no cover, sloped-sided storage
	 outside, no cover, straight-walled storage outside, roof but with open sides
	outside, with a permanent floating cover
	 outside, with permanent, tight fitting cover (treated manure/material) outside, no cover
	inside, undernead) slatted floor
J	Inside, underneath slatted floor
	Liquid
00	Indicate the manure storage facilities on the subject lands Storage already exists No storage required (manure/material is stored for less than 14 days) Liquid

Zoning amendment process

Purpose: a zoning by-law amendment is required to change a zone symbol on a property to permit expanded or different land uses on a specific property. A zoning by-law amendment may also be requested to change a zone provision (setback or similar regulation) or general provision.

Process: Discuss your proposal with the municipal planning department prior to submitting your application. Make your application to the planning department along with the required fee. A planning staff report will be prepared and a public meeting will be set. The applicant will be advised of the time and date of this meeting and invited to make representation at this time in order to explain why the zoning amendment request is being made.

You can expect a decision on your application within 150 days. This time is used to review the application, set up a public meeting, post the required public notice, draft a zoning by-law amendment and ensure that all other required documentation is in order.

At least 20 days prior to the public meeting, notice of the public meeting is either sent to every assessed property within 120 metres (400 feet) of the subject property or a notice is placed in the appropriate local newspaper. The applicant or a representative must attend the public meeting to explain why the zoning amendment is required to members of the Council and the public, as well as answer any questions that may arise.

A site plan and agreement may be required to be negotiated prior to any further proceedings of the rezoning process. Following the public meeting and if Council is satisfied with the application, an amending by-law will be considered by Council. Should the by-law be passed, a notice of passing is prepared and sent to everyone on the first mailing list or published in the newspaper. A 20 day appeal period is required to be included in this notice to allow anyone to appeal the by-law to the Ontario Municipal Board.

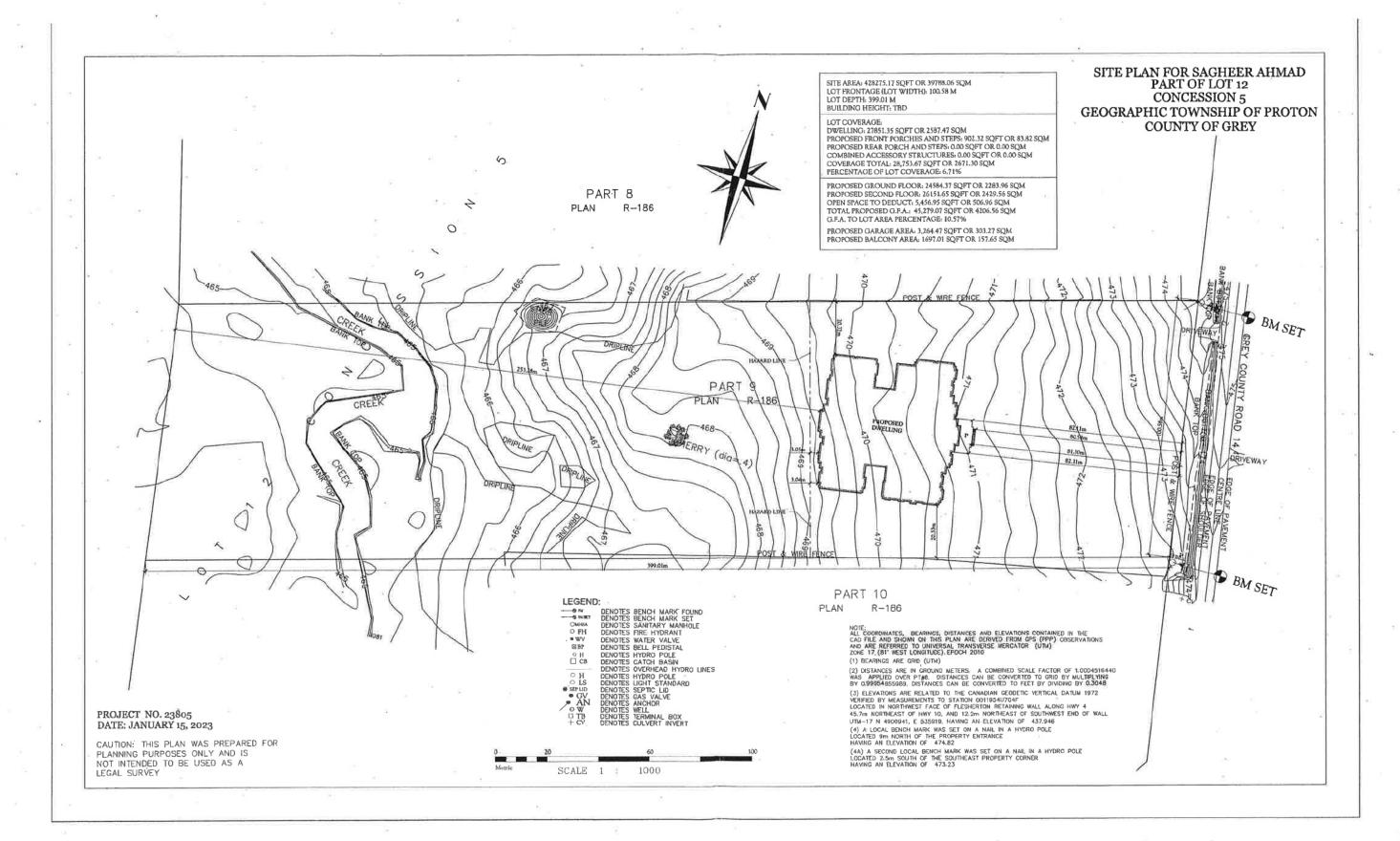
Should your application not be approved by Council, you also have the right to appeal to the Local Planning Appeals Tribunal within the same 20 day appeal period. More information is available by contacting the municipal planning department or on the Web at: http://elto.gov.on.ca/news/local-planning-appeal-tribunal/

If the application is approved and no appeal is filed, a notice of no appeal is prepared and sent to the applicant at which time the process is now completed. A building permit would not be available for any works associated with the by-law until the appeal period has passed and if no appeals were filed.

Zoning by-law emendment process summary

- 1. Pre-consultation (required by By-law 66-2012)
- 2. Submit application
- Clerk sets a public meeting
 Notice sent to neighbours within 120 metres (400 feet) and various agencies, 20 days prior to public meeting.
- Public meeting
 Applicant and/or agent should attend to resolve any potential concerns.
 Council will consider the proposal and may pass a by-law that meeting.
- Appeal period After a Notice of Passing for the by-law amendment is sent to neighbours within 120 metres (400 feet) and agencies, 20 day appeal period begins.
- Decision final
 If not appeal is filed with the Township within the appeal period, the process
 is complete and the zoning by-law amendment is in full force and effect.

please do not return this page



November 14, 2024

Affidavit

Rebecca Baker, on events of the morning November 13, 2024

On November 13, 2024 at 10:17 a.m. after just leaving my property heading south on Grey Rd. 14, I was stopped by a south Asian man at the side of the road at the C25-24 site. He identified himself as Mr. Rushpal. Mr. Rushpal requested he speak with me at this property at 085407 Grey Rd. 14. In regards to the zoning amendment C25-24.

farrived at Mr. Rushpal's at approximately 10:30 a.m. I was not aware that another person would be joining us until a few minutes later when Mr. Ahmad arrived.

Having been sat down in a corner in the Livingroom between the two gentleman I felt slightly uncomfortable. They discussed what the building would be and handed me the letter, attached, that has an explanation of their intent with the building that they would like to build. They explained that they both have children with disabilities and how this building would be a wonderful place for the disabled children and their families and the neighbourhood! Saying that we are all welcome.

My questions in regards to the buildings size was explained that due to wheelchairs larger rooms are needed for manoeuvring in bedrooms and bathrooms and that there would be play/exercise rooms. When I questioned again about the size, Mr. Ahmad said that there would also be an indoor pool.

When asked about where all the soil would go, Mr. Ahmad said it would be given to however would take it, people are always looking for soil. I explained due to regulation, that soil cannot be moved off site without a permit. We did not go over all the concerns of the Gildale Alliance.

It was mentioned that a bridge would be build over the river to access the west side. I explained that there is no building allowed in the provincially significant wetlands. The topic was changed.

Mr. Rushpal asked if I would give him Manny Da Silva's telephone number, I declined to do so. I do not give out anyone's number without their consent.

I was asked if I would contact the people who signed the petition to arrange a meeting so that they can explain the C25-24 site and the building to the group (Gildale Alliance). I agreed. I cannot say I was under duress, but I was certainly uncomfortable. The meeting ended at 11:30 a.m. Later the same day via text the meeting was set for Saturday, November 16, 2024 at 3:00 p.m.

I received a phone call from Mr. Rushpal at 7:38 p.m., November 13, 2024, requesting to know how many people had replied to come to the meeting and that he needed to know in order to arrange the refreshments, coffee and donuts. I advised him that I had yet to send the email. At this point I feel that I am being pushed.

After reflecting on the discussion that I had with Mr. Ahmad and Mr. Rushpal, I no longer wished to assist them and regret having said I would.

November 14, 2024 at 10:54 a.m. I received a call from Mr. Ahmed. I did not answer the phone and let it go to voice mail. Mr. Ahmad asking again about the meeting, if I have contacted them and how many would be attending. I did not reply to his request.

November 14, 2024, I sent to Mr. Ahmad and Mr. Rushpal via text message at 12:10 p.m. the letter below.

To: Mr. Sagheer Ahmad

November 14, 2024

Mr. Rushpal

After our impromptu meeting on November 13, 2024, that I was not prepared for, nor had support, another person with me, I have reflected on our discussion and spoken with a few people and now find that I cannot, in good conscious, contact the people who signed the petition, Gildale Alliance, with your request for a meeting on November 16, 2024, 3:00 p.m. as there is already a meeting scheduled with the municipality for the same purpose on November 27, 2024, 1:00 p.m. via Zoom, when you will have the opportunity to put forth your cause and case then.

I sympathize, understand and recognize that there is a need for such a facility, however, our concerns are valid and should/need to be heard by the council of the Township of Southgate on November 27, 2024.

Please respect the due process and my privacy by not contacting me or attending my property.

Regards,

Rebecca Baker



NOU. 15 12024

To The HOME OWNER

Lecewied Nov. 15/2004 Rebecca Baker

Dear Neighbours,

I am the owner of subject land for rezoning from Residential to C5 for the purpose Residence and Day care centre for Special need children, see below:



I wanted to address some misconceptions regarding the rezoning application and the public meeting scheduled by the Township of Southgate for November 27th, 2024. It's become clear to me that there may be some confusion, and I feel it's my responsibility to clarify my plans and intentions.

First and foremost, I sincerely apologize for not sharing my plans with you earlier. I made several attempts to connect, but unfortunately, I was unable to meet with anyone during my visits. I now realize it was a mistake not to keep you informed from the start.

My goal is to establish a **facility for children with disabilities**, where parents can leave their children in a safe, supportive environment while they are at work, or in emergency situations when they are unable to care for them. This facility will operate **not-for-profit** under a **charitable trust**, and the property will be permanently dedicated to this cause—there are legal protections in place to ensure the facility cannot be sold.

The facility will have a **limited capacity**, with the goal of serving up to **10-12 children** at any given time, and no more than **8 overnight**. Families will contribute to the facility through donations, supported in part by government funding, but the focus will always be on providing care for the community, not generating profit.

I want to assure you that the **neighborhood's peace and privacy** will be my top priority. The facility will be run by qualified staff, including **trained Personal Support Workers** and a **Registered Nurse** who will be onsite at all times. My wife and I will be personally involved in the operation of the facility, as we understand the needs of children with disabilities—we have a son who also has special needs.

In addition, I've built my own residence attached to the facility to allow us to be present and actively involved, ensuring everything runs smoothly and respectfully within the community.

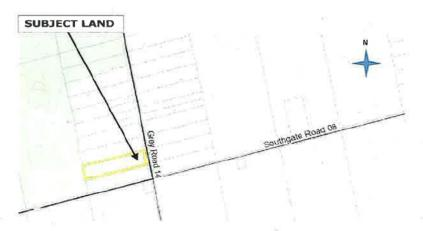
If you have any questions or concerns, or if you would like more information, please feel free to contact me directly at (647) 229-6353. Alternatively, we can arrange a meeting either at the site or at Mr. Rushpal's house at 85407 Grey Road 4 (the corner house). Please reach out to either myself or Mr. Rushpal at (647) 780-7071 to confirm a convenient time.

I appreciate your understanding and support as I work to provide this important service for children and families in our community.

Sincerely, Sagheer Ahmad Received NOV. 15/2024 Releases Baker

Dear Neighbours,

I am the owner of subject land for rezoning from Residential to C5 for the purpose Residence and Day care centre for Special need children, see below:



I wanted to address some misconceptions regarding the rezoning application and the public meeting scheduled by the Township of Southgate for November 27th, 2024. It's become clear to me that there may be some confusion, and I feel it's my responsibility to clarify my plans and intentions.

First and foremost, I sincerely apologize for not sharing my plans with you earlier. I made several attempts to connect, but unfortunately, I was unable to meet with anyone during my visits. I now realize it was a mistake not to keep you informed from the start.

My goal is to establish a **facility for children with disabilities**, where parents can leave their children in a safe, supportive environment while they are at work, or in emergency situations when they are unable to care for them. This facility will operate **not-for-profit** under a **charitable trust**, and the property will be permanently dedicated to this cause—there are legal protections in place to ensure the facility cannot be sold.

The facility will have a **limited capacity**, with the goal of serving up to **10-12 children** at any given time, and no more than **8 overnight**. Families will contribute to the facility through donations, supported in part by government funding, but the focus will always be on providing care for the community, not generating profit.

I want to assure you that the **neighborhood's peace and privacy** will be my top priority. The facility will be run by qualified staff, including **trained Personal Support Workers** and a **Registered Nurse** who will be onsite at all times. My wife and I will be personally involved in the operation of the facility, as we understand the needs of children with disabilities—we have a son who also has special needs.

In addition, I've built my own residence attached to the facility to allow us to be present and actively involved, ensuring everything runs smoothly and respectfully within the community.

If you have any questions or concerns, or if you would like more information, please feel free to contact me directly at (647) 229-6353. Alternatively, we can arrange a meeting at Mr. Rushpal's house at 85407 Grey Road 4 (the corner house) on Saturday Nov. 16th at 3pm and please reach out to either myself or Mr. Rushpal at (647) 780-7071 to confirm your presence.

I appreciate your understanding and support as I work to provide this important service for children and families in our community.

Sincerely, Sagheer Ahmad

To the Township of Southgate Counsil

From the Gildale Alliance, Southgate, ON

Opposed to C25-24, Proposed Zoning By-law Amendment

We, the undersigned, residence of Southgate Ontario, 'Gildale Alliance', are strongly opposed to the application of C25-24 amendment to change the subject land from Present zoning Residential Type 6 Zone (R6) to Requested zoning of Recreational Commercial Zone (C5).

The list of concerns and application discrepancies, is vast, please see Addendum 1 and Addendum 2. The proposed Recreation Community Care Centre for individuals with disabilities and proposed residence Group Home is not a good fit for this rural residential, farming community.

We, the undersigned, call on the council of the Township of Southgate Ontario to deny the approval of the C25-24 application.

Date	Address	Sign	ature
9/ [1.	
0/1/2014		1-11/	n #11
0/1/2021		111	
9/11/2024			
7/1/2009			
9/11/2029		12 8110	
9/11/2024			
4111/2021			
9/11/2024			
9/11/2021	on collected in this petition v	0.4	

To the Township of Southgate Counsil

From the Gildale Alliance, Southgate, ON

Opposed to C25-24, Proposed Zoning By-law Amendment

We, the undersigned, residence of Southgate Ontario, 'Gildale Alliance', are strongly opposed to the application of C25-24 amendment to change the subject land from Present zoning Residential Type 6 Zone (R6) to Requested zoning of Recreational Commercial Zone (C5).

The list of concerns and application discrepancies, is vast, please see Addendum 1 and Addendum 2. The proposed Recreation Community Care Centre for individuals with disabilities and proposed residence Group Home is not a good fit for this rural residential, farming community.

We, the undersigned, call on the council of the Township of Southgate Ontario to deny the approval of the C25-24 application.

Date	Address	Signature
ilala	4	
L.C		
_ !!		
3		
5 11 09/	22 ²	
11/09	24	0.100
11/09	12	
8 11100	b4	
The i	formation collected in this petition will become	ome part of the Public Record

2 of 7

To the Township of Southgate Counsil

From the Gildale Alliance, Southgate, ON

Opposed to C25-24, Proposed Zoning By-law Amendment

We, the undersigned, residence of Southgate Ontario, 'Gildale Alliance', are strongly opposed to the application of C25-24 amendment to change the subject land from Present zoning Residential Type 6 Zone (R6) to Requested zoning of Recreational Commercial Zone (C5).

The list of concerns and application discrepancies, is vast, please see Addendum 1 and Addendum 2. The proposed Recreation Community Care Centre for individuals with disabilities and proposed residence Group Home is not a good fit for this rural residential, farming community.

We, the undersigned, call on the council of the Township of Southgate Ontario to deny the approval of the C25-24 application.

Date	Address	Signature
Nov.9/24		
Nov.9/24		
Mar. 9/34		
2 NOV . 4/24		
3 Nov 9/24		
4 NOV. 89 BU	1 1/2	
5 Nov 09/21		11 11
6 NOV-9124		P1 4/1-2
A Nov 7/24	100	
The information	on collected in this petition wil	l become part of the Public Record

30/7

To the Township of Southgate Counsil


From the Gildale Alliance, Southgate, ON

Opposed to C25-24, Proposed Zoning By-law Amendment

We, the undersigned, residence of Southgate Ontario, 'Gildale Alliance', are strongly opposed to the application of C25-24 amendment to change the subject land from Present zoning Residential Type 6 Zone (R6) to Requested zoning of Recreational Commercial Zone (C5).

The list of concerns and application discrepancies, is vast, please see Addendum 1 and Addendum 2. The proposed Recreation Community Care Centre for individuals with disabilities and proposed residence Group Home is not a good fit for this rural residential, farming community.

We, the undersigned, call on the council of the Township of Southgate Ontario to deny the approval of the C25-24 application.



To the Township of Southgate Counsil

From the Gildale Alliance, Southgate, ON

Opposed to C25-24, Proposed Zoning By-law Amendment

We, the undersigned, residence of Southgate Ontario, 'Gildale Alliance', are strongly opposed to the application of C25-24 amendment to change the subject land from Present zoning Residential Type 6 Zone (R6) to Requested zoning of Recreational Commercial Zone (C5).

The list of concerns and application discrepancies, is vast, please see Addendum 1 and Addendum 2. The proposed Recreation Community Care Centre for individuals with disabilities and proposed residence Group Home is not a good fit for this rural residential, farming community.

We, the undersigned, call on the council of the Township of Southgate Ontario to deny the approval of the C25-24 application.

Date	Address	Signature
160-10	,	Mr. C. I O
MOV/10.		-1
Nov/10		
Nov /10	•	
NOU. 10		
Nov 10 1	,	
NovII		
Nov.11		
May 11		
The information collected in this petition		will become part of the Public Record

To the Township of Southgate Counsil


From the Gildale Alliance, Southgate, ON

Opposed to C25-24, Proposed Zoning By-law Amendment

We, the undersigned, residence of Southgate Ontario, 'Gildale Alliance', are strongly opposed to the application of C25-24 amendment to change the subject land from Present zoning Residential Type 6 Zone (R6) to Requested zoning of Recreational Commercial Zone (C5).

The list of concerns and application discrepancies, is vast, please see Addendum 1 and Addendum 2. The proposed Recreation Community Care Centre for individuals with disabilities and proposed residence Group Home is not a good fit for this rural residential, farming community.

We, the undersigned, call on the council of the Township of Southgate Ontario to deny the approval of the C25-24 application.



To the Township of Southgate Counsil

From the Gildale Alliance, Southgate, ON

Opposed to C25-24, Proposed Zoning By-law Amendment

We, the undersigned, residence of Southgate Ontario, 'Gildale Alliance', are strongly opposed to the application of C25-24 amendment to change the subject land from Present zoning Residential Type 6 Zone (R6) to Requested zoning of Recreational Commercial Zone (C5).

The list of concerns and application discrepancies, is vast, please see Addendum 1 and Addendum 2. The proposed Recreation Community Care Centre for individuals with disabilities and proposed residence Group Home is not a good fit for this rural residential, farming community.

We, the undersigned, call on the council of the Township of Southgate Ontario to deny the approval of the C25-24 application.

Date	Address	Signature
11/11/20		
12/11/24		
12 111124		
12/1/24		.,
13/11/21		
B/11/24	, ,	and a second
13/11/24		
13/11/24		

Addendum # 1 to Gildale Alliance Petition

Zoning amendment Application Discrepancies C25-24

November 4, 2024

Revised Nov. 8, 2024

It says no livestock within 450 meters...there are multiple neighbors with livestock within that 450 meters (see images). The image shows only 398 m to a large livestock operation

#11 contradicts 27

#12 they only marked off wetlands and food plain, and how can you have flood plain without having streams, water resources, fisheries. It is also wooded area, heritage land, crop land and ANSI

13 it's not rural it's currently being farmed so it's agriculture

18 yes it will remove employment, i.e. cash crop

25 storm management ... a ditch for 29000 square feet???

Sewage waste will always flow downhill to the creek

What amount of tile, drainage/ runs will support this facility

27 where is the sketch plan with easement or right off way, restrictions, covenants, or other agreements ...why did you answer yes to it?

31 no documents supporting environmental impact, hydrologic, traffic study, market area study, storm water management report?

Schedule A

Why fill Schedule A If no livestock within 450 m?

Cash crop is not marked off, when it is clearly being farmed currently and has been for the last 20 plus years.

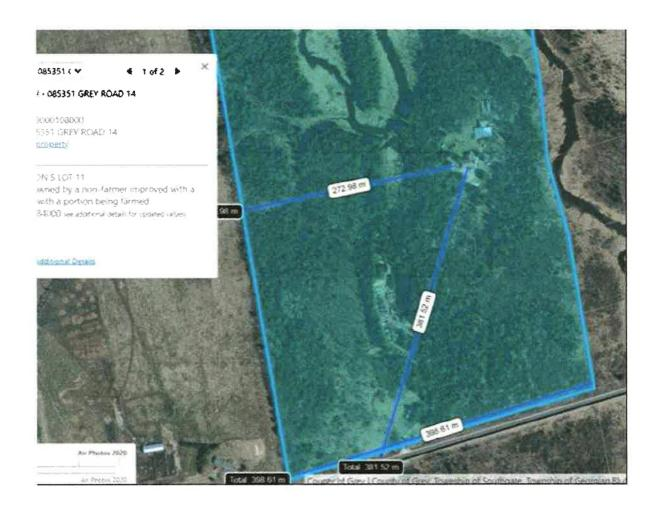
- ii) the land is an employment for a farmer currently, so it's not stopped farming
- iii) no total numbers of farms left land

iv) no total number of tillable lands

ix) yes, there are barns within 450 m of the property, once again no sketch

x) beef farms and other livestock farms on these other properties

Nothing else after x is filled in and it's the left blank for Schedule A



Author: Wendy Bos

Revised: Rebecca Baker

Addendum # 2 to Gildale Alliance Petition

File: C25-24 November 4, 2024

Revised Nov. 8, 2024

Concerns

- How many people will be staying at this facility at any given time, individuals with disabilities and group home residence
- How will sewage be handled
- How does or will this affect the South Saugeen River (creek), Environmentally Protected Area, the Provincially Significant Wetlands, endangered species i.e. Snapping Turtles and Keystone species i.e. Beaver
- Property Value decrease
- Reduced agricultural land, 2 Hectare
- What type of disabilities, physical, mental, what protection will be offered/given to the neighbourhood
- Will pharmaceuticals be stored on site? How will they be secured and disposed of?
- In case of a flood or emergency, how are the disabled to be protected
- Light pollution
- Noise pollution
- Traffic volume
- Parking
- Destroying the nature of the environment and existing neighbourhood community. Does not fit into the context of the surrounding area
- No infrastructure- Parks, stores, enrichment nearby
- Truck traffic, safety
- -Trespassing onto neighbours' properties. How will this be addressed
- Crime, emergencies, response time of police and fire services
- Water supply, drilled well, affect on neighbouring properties wells
- Building too close to the hazard line

- Large size footprint of structure, where will the excavated soil go? Environmental Protection Act, Ontario Regulation 406/19

- Storm management, due to the large square footage of the facility, how will the adjacent properties be affected and protected from flooding, is the ditch sufficient?

Author: Rebecca Baker

Revised: RB



Planning Justification Report

Xplore Inc.

Telecommunication Site: (ON8409)

Sarah Duncan, Government Affairs 10/7/2024

Xplore Inc justification for a proposal to erect a 45m tall self-support style communications structure and related equipment at 084231 Southgate Township Rr. 8, Mount Forest, ON



1.0 Introduction

FB Connect has been retained by Xplore Inc with respect to a proposal to build a new freestanding communications base station facility on the lands identified 084231 Southgate Township Rr. 8, Mount Forest. The purpose of this report is to provide analysis and justification in support of the proposed facility and to assist the land-use authority in providing comments on the proposed development.

2.0 Background

A continual growth in demand for wireless products and their associated services has created a need for increased wireless network infrastructure. Mobile phones and other wireless devices cannot operate without the necessary infrastructure, which is made up of transmitting and receiving antenna sites located on support structures, commonly referred to as "cell towers".

New infrastructure requirements are determined by monitoring the wireless network and identifying areas with weak or insufficient coverage. Xplore network planners isolate the areas requiring improvements and conduct coverage studies to determine the ideal co-ordinates for a new antenna base station. Real estate investigations determine feasible locations for new sites. New locations include existing towers (colocation), tall buildings or other feasible structures and of course new free-standing support structures.

3.0 Proposal

Xplore has proposed a new free standing 45.0m tall lite duty self support type communication facility ON8409. The proposal supports enhanced wireless voice & data coverage and capacity for the surrounding areas.

3.1 Location

Xplore's proposed location is on property described as 084231 Southgate Township Rr. 8, Mount Forest. The proposed facility would be located approximately 200m east of Southgate Township Road 08 and Southgate Sideroad 55 (Figure 1 & 2).

The tower is proposed to be located on the south side of the property and has the geographic coordinates:

Latitude: 44.026921 Longitude: -80.649327

68 forbesbrosltd.ca



Figure 1- Area Map

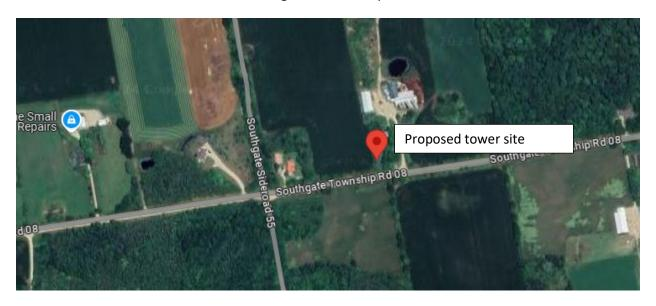
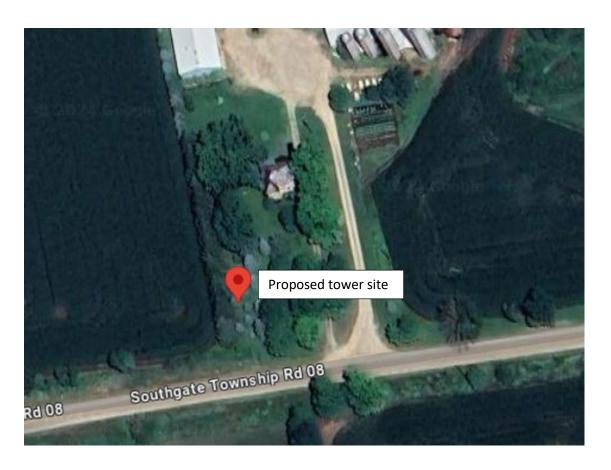


Figure 2 – Tower Location





3.2 Design

Xplore has proposed a 45.0m tall lite duty self support style structure within a 3m x 3m area, transmitting and receiving antennas, and radio equipment (see Figure 3). Xplore currently has equipment on the existing silo however, it can no longer accommodate additional technologies. The silo site will be decommissioned upon the completion of this tower.

The tower height allows the antenna equipment to propagate wireless signals over top of obstacles (trees, buildings, varying topography) and maintain line of sight connections to other Xplore facilities in the network.

The proposed installation provides an opportunity to accommodate future technologies as well as potential co-location with other licensed carriers, thus limiting the number of new tower structures required in the area.

Figure 3 - Tower Elevation



70 forbesbrosltd.ca



4.0 Rationale

The selection of a wireless communications site works similarly to fitting a piece into a puzzle. In this case, the puzzle is a complex radio network. Client demand, radio frequency engineering principles, local topography and land use opportunities working in concert with one another direct the geography of Xplore sites.

In identifying a potential tower location and design, Xplore examined the local area, assessed the visibility of the structure and considered possible tower designs. Xplore evaluated the best location for a new facility using the following criteria;

4.1 Technical Requirements

The performance of a wireless network is dependent on the geographical location of its equipment, height of its antennas, line of sight requirements, the demand customers place on the network, as well as proximity to the network users. In expanding its wireless network, Xplore is seeking to improve service for areas northeast of Mount Forest.

Xplore can achieve enhanced coverage and capacity with the proposed facility ON8410.

4.2 Evaluation of Existing Structures

Co-location and rooftop deployment are the first locations considered in achieving new coverage objectives. In order for site sharing to be considered technically feasible, existing telecommunication sites and other tall structures must be located within the search area prescribed by Xplore network planners and engineers. These locations must also provide adequate deployment height and structural capacity to hold additional equipment.

Site sharing investigations revealed that there are no existing facilities within 500m of Xplore's proposed location.





4.3 Land-use Consideration

The site is located on property designated Agriculture (A1) and the subject property is abutted by additional Agricultural lands. The distance to the closest residential property from the tower is approximately 150m.

Given the coverage objectives of this site we feel it is the best possible location. The proposed facility will enhance coverage for surrounding area as well as to travellers along the roadways while maintaining a significant setback to any Natural Heritage uses. Although the Township's Policy's recommends a setback from property lines, it was not possible at this location. In working with the landowner, a few locations near their buildings were ruled out (septic field & future development) and we did not want to interfere with active agricultural areas

5.0 Review of Development Plan

5.1 Municipal Consultation Process

Xplore is regulated and licensed by Industry Canada to provide inter-provincial wireless voice and data services. As a federal undertaking, Xplore is required by Industry Canada to consult with land-use authorities in siting new mobile base station locations.

The consultation process established under Industry Canada's authority is intended to provide the local land-use authorities an opportunity to address land-use concerns while respecting the federal government's exclusive jurisdiction in the siting and operation of wireless voice and data systems.

As the provisions of the Ontario Planning Act and other municipal by-laws and regulations do not apply to federal undertakings, wireless communication facilities are not required to obtain municipal permits of any kind. Xplore is required to follow established and documented telecommunication protocols or processes set forth by land-use authorities.

5.2 Public Consultation

In accordance with Industry Canada procedures, public consultation is required for most new telecommunication facility proposals. Per Industry Canada's guidelines default public consultation is conducted via written notification to property owners within three times (3x) the height of the tower measured from the base or outer most point of the tower. Depending on the height of the proposed facility a public notice in a locally circulated newspaper may also be warranted.

Both forms of notice must contain basic information about the proposal (location, design etc.) as well as contact information for the proponent and a thirty (30) day window to submit comments or questions to the proponent.

Public consultation requirements may vary where an established local policy or protocol is in effect.

5.3 Federal Requirements

In addition to the requirements for consultation with municipal authorities and the public, Xplore must also fulfill other important obligations including the following:

72 forbesbrosltd.ca



Canadian Environmental Assessment Act

Industry Canada requires that the installation and modification of antenna systems be completed in a manner that complies with appropriate environmental legislation. This includes the Canadian Environmental Assessment Act, 2012 (CEAA 2012), where the antenna system is incidental to a physical activity or project designated under CEAA 2012 or is proposed to be located on federal lands.

Xplore attests that the antenna system proposed will be installed and operated in a manner that respects the local environment and complies with all statutory requirements.

Transport Canada's Aeronautical Obstruction Marking Requirements

Aerodrome safety is under the exclusive jurisdiction of NAV Canada and Transport Canada. An important obligation of wireless proponents is to comply with Transport Canada / NAV Canada aeronautical safety requirements. Transport Canada performs an assessment of the proposal with respect to the potential hazard to air navigation and notifies Xplore of any painting and/or lighting requirements for the antenna system. The necessary applications have been submitted.

For additional information, please see the Transport Canada website at: http://www.tc.gc.ca/eng/civilaviation/regserv/cars/part6-standards-standards621-3808.htm

Health Canada's Safety Code 6 Compliance

Health Canada is responsible for research and investigation to determine and promulgate health protection limits for exposure to radio-frequency (RF) electromagnetic energy. Accordingly, Health Canada has developed a guideline entitled "Limits of Human Exposure to Radiofrequency Electromagnetic Fields in the Frequency Range from 3Khz to 300Ghz – Safety Code 6". The exposure limits specified in Safety Code 6 are established by reviewing all peer-reviewed scientific research in the area of human health and RF exposure. Included in this review are hundreds of studies conducted over the past 50 years.

Radiocommunication, including technical aspects related to broadcasting, is under the responsibility of the Ministry of Industry (Industry Canada) which has the power to establish standards, rules, policies and procedures. Industry Canada, under this authority has adopted Safety Code 6 for the protection of the general public. With this adoption, Industry Canada requires all proponents and operators to ensure that their installations comply with Safety Code 6 at all times, including any changes to the code and including any combined effects from other installations in the nearby radio environment.

Xplore attests that the radio antenna system described will comply with Health Canada's Safety Code 6 limits, as may be amended from time to time, for the protection of the general public including any combined effects of additional carrier co-locations and nearby installations within the local radio environment.

Engineering Practices

Xplore attests that the radio antenna system as proposed for this site will be constructed in compliance with the National Building Code and the Canadian Standards Association and comply with good engineering practices including structural adequacy.



6.0 Summary and Conclusion

As communities continue to grow to depend on wireless products and their services, it will be necessary to improve network coverage and quality. Improving network coverage and quality is achieved by increasing mobile base station infrastructure to fill coverage gaps and increase capacity for current and future wireless users.


In response to the demand for high quality wireless services in Ontario, specifically in the area of the Township of Southgate, Xplore has proposed a communications site that achieves the technical requirements of the network while maintaining a significant setback to any residential land uses.

I look forward to working with the Municipality in providing enhanced wireless services to the community. Should you require any further information please do not hesitate to contact me at 587.894.0773or by email at sduncan@forbesbrosltd.ca

Sincerely,

Sarah Duncan

Sarah Duncan, Government Affairs FB Connect 482 South Service Road East, Unit 130 Oakville, ON L6J 2X6









October 25, 2024

Dear Current Resident / Owner,

Re: INFORMATION PACKAGE FOR AN XPLORE INC. COMMUNICATIONS FACILITY

PROPOSAL AT 084231 Southgate Township Rr. 8, Mount Forest, **ON**.

Coordinates: Latitude: 44.026921 Longitude: -80.649327

Xplore Inc. Communications Site: ON8409 Landerkin

FB Connect, in our capacity as agent to Xplore Inc. is submitting this information package to formalize the consultation process related to the installation and operation of a communications facility. We have been in discussions with the Township of Southgate to begin the local public consultation process. This letter serves as an invitation to submit any questions or comments to the proponent or municipality (details below).

THIS NOTICE serves as an invitation to any interested members of the public to submit comments/ questions to the individuals listed below by **December 7**, **2024**.

A **virtual** public meeting will be held on **November 27**, **2024**, **at 1:00PM**. Public comments and virtual attendance are welcome. To request information regarding the meeting, please contact Sarah Duncan or the Township of Southgate using the contact details below prior **to November 27**, **2024**.

PLEASE TAKE NOTICE the approval of this site and its design is under the exclusive jurisdiction of the Government of Canada through Innovation, Science and Economic Development Canada (ISED). For more information on the federal process pertaining to these installations please contact the local ISED office at: spectrumwodo-spectrebdsoo@ised-isde.gc.ca OR Tel: 1-855-465-6307.

NOTE: If you wish to speak at the meeting or join electronically, please register in advance by contacting the Clerk, Lindsey Green using the contact information below:

Igreen@southgate.ca or 519-923-2110 ext. 230

The meeting will be livestreamed on the Township YouTube Channel: https://www.youtube.com/user/SouthgateTownship



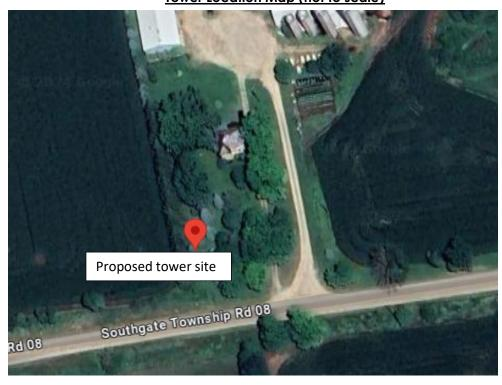
Proposed Site and Background Information

Xplore Inc.'s installation is proposed to be built on the subject property located approximately The proposed facility would be located approximately 200m east of Southgate Township Road 08 and Southgate Sideroad 55 (see Location Map). The proposed installation is required to provide Xplore Inc. customers with improved internet network coverage and data services.

Location Map (not to scale)



Tower Location Map (not to scale)



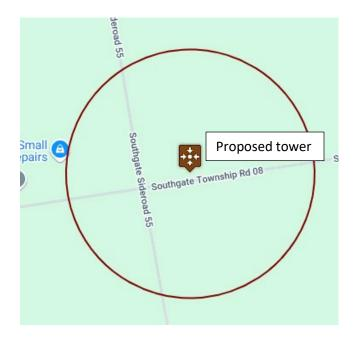


Existing Infrastructure and Alternate Locations

Prior to proposing a new freestanding mobile base station facility, the area is investigated for existing tower infrastructure and/or tall structures suitable for antenna deployment.

Our investigations showed there are no existing tower facilities within 0.5km of Xplore Inc.'s proposed location.

The proposed Xplore Inc. installation provides an opportunity to accommodate colocation with other licensed carriers, thus limiting the number of new tower structures required in the area.



The Proposed Installation

The proposed installation is a lite duty self support style communications structure. The tower installation is a triangular structure and will be 45m in height and occupy a footprint of approximately 3 metres by 3 metres. The tower will have an anti-climb mechanism. Transmitting and receiving antenna equipment is mounted to the upper portion of the structure as well as provisions for future technology services.



Page 3





Above: Photosim of the proposed tower before and after-looking west on Southgate Township Road 8

Federal Requirements

In addition to the requirements for consultation with municipal authorities and the public, Xplore Inc. must also fulfill other important obligations including the following:

Impact Assessment Act (IAA) Formerly Canadian Environmental Assessment Act Innovation, Science and Economic Development Canada ("ISED" formerly Industry Canada) requires that the installation and modification of antenna systems be done in a manner that complies with appropriate environmental legislation. This includes the Impact Assessment Act, 2019 (IAA), where the antenna system is incidental to a physical activity or project designated under IAA, or is located on federal lands.

Xplore Inc. attests that the radio antenna system as proposed for this site is not located within federal lands or forms part of or incidental to projects that are designated by the Regulations Designating Physical Activities or otherwise designated by the Minister of the Environment as requiring an environmental assessment. In accordance with the Impact Assessment Act, this installation is excluded from assessment.

For additional detailed information, please consult the Impact Assessment Act at: https://laws-lois.justice.gc.ca/eng/acts/l-2.75/

Engineering Practices

Xplore Inc. attests that the radio antenna system as proposed for this site will be constructed in compliance with the National Building Code and The Canadian Standard Association and respect good engineering practices including structural adequacy.



Transport Canada's Aeronautical Obstruction Marking Requirements

Xplore Inc. attests that the radio antenna system described in this notification package will be installed and operated on an ongoing basis to comply with Transport Canada and NAV Canada aeronautical safety requirements. Xplore Inc. has submitted the necessary application to Transport Canada.

For additional detailed information, please consult Transport Canada at: http://www.tc.gc.ca/eng/civilaviation/regserv/cars/part6-standards-standard621-3808.htm

Health Canada's Safety Code 6 Compliance

Xplore Inc. attests that the radio antenna system described in this notification package will be installed and operated on an ongoing basis so as to comply with Health Canada's Safety Code 6, as may be amended from time to time, for the protection of the general public including any combined operation of additional carrier co-locations and nearby installations within the local radio environment.

More information in the area of RF exposure and health is available at the following web site: Safety Code 6: https://www.canada.ca/en/health-radiation/consumer-radiation/radiofrequency-fields.html and <a href="https://www.canada.ca/en/health-canada/services/environmental-workplace-health/reports-publications/radiation/safety-code-6-health-canada-radiofrequency-exposure-guidelines-environmental-workplace-health-health-canada.html

Innovation, Science and Economic Development Canada (ISED) Spectrum Management

Please be advised that the licensing of this site and its design is under the exclusive jurisdiction of the Government of Canada through CRTC and ISED. Information relating to ISED's public consultation guidelines *CPC-2-0-03 – Radiocommunication and Broadcasting Antenna Systems* is available at http://www.ic.gc.ca/eic/site/smt-gst.nsf/eng/sf08777.html or you may contact the local ISED office at: 4475 North Service Road, Suite 100

Burlington, ON L7L 4X7 Fax: 905-639-6551

Email: spectrumswodo-spectrebdsoo@ised-isde.gc.ca

Municipal and Public Consultation

In accordance with the ISED consultation guidelines "Radiocommunication and Broadcasting Antenna Systems (CPC-2-0-03)" and the Township of Southgate's "Communication Tower & Antenna Projects Planning approval Policy & Guidance Document", this information package has been mailed to all property owners within 120m of the subject property.

FB Connect on behalf of Xplore Inc. Communications is committed to effective municipal and public consultation. This notice serves as invitation to submit comments in writing to the proponent. Please provide written comments and feedback to the contact provided below by **XXXX**, **2024**.

Contact Information:

FB Connect

Sarah Duncan Government & Public Relations 482 South Service Road E, Suite 130 Oakville, ON L6J 2X6 Phone: (587) 894-0773

Email: sduncan@forbesbrosltd.ca

Township of Southgate

Victoria Mance, Junior Planner 185667 Grey County Road 9 Dundalk, Ontario N0C 1B0 Tel: 519-923-2110 ext. 235 Email: vmance@southgate.ca From: planning@grey.ca

To: Southgate Planning; Lindsey Green; Elisha Milne

Subject: Revised County comments for Xplore Communication Tower - 084231 Southgate Township Rd 8

Date: November 14, 2024 11:53:28 AM

Revised County comments for Xplore Communication Tower - 084231 Southgate Township Rd 8

Hello Southgate,

Schedule A of the County OP designates the subject lands as 'Agricultural'. Section 8.9.4(1) states,

The County supports the provision of high quality telecommunications services throughout the entire County including broadband/fibre and cellular services both within settlement areas and rural areas

Further, Section 8.9.4(5) of the County OP states,

Recognizing that telecommunications towers are exempt from municipal zoning by-laws and Section 41 of the Planning Act, municipalities are encouraged to work with Industry Canada to develop local telecommunication tower sitting protocols that:

a) Prefer a minimum 250 metre setback from all residential zones and dwellings wherever possible, unless necessary to provide adequate service to such areas;

The proposed telecommunication facility is located within agricultural lands and will increase the quality of telecommunications services. The proposed telecommunication facility has a setback of approximately 150 metres; therefore, County Planning staff recommend that the proposed tower be relocated 250 metres from the nearest dwelling not owned by the property owner, if possible.

County Planning Ecology staff have reviewed the subject application and have no concerns.

Provided that, if possible, the proposed tower be relocated 250 metres from the nearest dwelling not owned by the property owner; County Planning staff have no concerns with the subject application.

Please note, a paper copy will not be provided unless requested.

Let us know if you have any questions.

Best regards,

Derek McMurdie

County of Grey, Owen Sound, ON

Township of Southgate

185667 Grey County Road 9, Dundalk, ON NOC 1B0

Jim Ellis,

Public Works Manager / Risk Management Official jellis@southgate.ca



Public Works Department

Date: October 31, 202	24
-----------------------	----

File No.: C27-24

Can a safe access be provided? Yes ⊠ No □

Road Drainage Concern: None

Road Standard: Rural gravel

Road Widening Necessary? Yes □ No 🗵

Entrance Requirements: Existing

Load Restricted Road:

Yes ⊠

No 🗆

Comments:

By-law 2021-123 Southgate Communication Tower & Antenna Projects Planning Approval Policy & Guidance Document – Site Selection and Structure Design – Section 3. Proponents shall be encouraged to locate telecommunication towers with at minimum setback to all property lines and to all existing buildings of a distance equivalent to the height of the tower plus 10 meters (measured from grade) with a justification report.

This application indicates the proposed tower to be erected in close proximity to Southgate Road 08 Right of Way and does not meet Section 3. of Bylaw 2021-123 requirements and is not supported by Public Works at this location.

Risk Management Office

Property is located in a Well Head Protection Area:			
□ WHPA "A"			
□ WHPA "B"			
□ WHPA "C"			
□ WHPA "D"			
Not Applicable ■			
Comments:			
Signed:			
Jim Ellis, Public Works Manager / Risk Management Official			

From: <u>Mike Oberle</u>
To: <u>Sarah Duncan</u>

Cc: Elisha Milne; Cc: Bill White; Victoria Mance; Group PlanningDeptEmails; Jim Ellis; Phil Schram; grey@ofa.on.ca

Subject: SVCA comment - Application for Xplore Communication Tower: 084231 Southgate Township Rd 8 (ON8409

Landerkin)

Date: October 10, 2024 2:27:54 PM

Attachments: image002.png image003.png

LOA.pdf

ON8409 - Site Sketch 15-Sep-24.pdf ON8409 Landerkin - Justification Report.pdf

Good day Sarah Duncan,

This email is further to the email of below regarding the above referenced project at the above referenced location.

Thank you for copying the SVCA.

Please be advised that there is no SVCA Approximate Screening Area (area where review and permit may be required from the conservation authority prior to development), on the above referenced property, based on the plans and maps/sketches provided, the proposed tower will not be within an SVCA Approximate Screening Area, and so further review/permit from the SVCA is not required for the tower proposal.

Please be aware that if work to install utilities along any roadway within the SVCA Approximate Screening Area is proposed, then review/permit from the SVCA may be required. I note that there is no SVCA Approximate Screening Area adjacent to this property within the Southgate Road 08 or within Southgate Sideroad 55 road allowances.

I trust that this is helpful.

For their refence, I am copying on this email, all those that you had copied on your email of below.

Any questions, please ask.

Kind regards,

Mike

Michael Oberle

Environmental Planning Coordinator

Cell: 519-373-4175

1078 Bruce Road 12, PO Box 150, Formosa, ON NOG 1W0

m.oberle@svca.on.ca

www.saugeenconservation.ca

From: Sarah Duncan <sduncan@forbesbrosltd.ca>

Sent: October 10, 2024 12:25 PM

To: Southgate Mailbox <southgate@SVCA.ON.CA>; Mike Oberle <m.oberle@SVCA.ON.CA>

Subject: FW: Application for Xplore Communication Tower: 084231 Southgate Township Rd 8 (ON8409 Landerkin)

**[CAUTION]: This email originated from outside of the organization. Do not click on links or open attachments unless you recognize the sender and know the content is safe.

Hi Mike,

Great to chat this morning.

Here is the third file that I was mentioning.

Sarah

Sarah Duncan

Government Relations

C: (587) 894-0773

The information transmitted is intended only for the addressee and may contain confidential, proprietary and/or privileged material. Any unauthorized review, distribution or other use of or the taking of any action in reliance upon this information is prohibited. If you receive this in error, please contact the sender and delete or destroy this message and any copies.

From: Sarah Duncan

Sent: October 7, 2024 4:28 PM

To: Elisha Milne < emilne@southgate.ca>

Cc: Bill White bwhite@tritoneng.on.ca; Victoria Mance vmance@southgate.ca; Group_PlanningDeptEmails@grey.ca; southgate@svca.on.ca; jellis@southgate.ca; pschram@southgate.ca; grey@ofa.on.ca

Subject: Application for Xplore Communication Tower: 084231 Southgate Township Rd 8 (ON8409 Landerkin)

Hello Elisha,

Thank you again for setting up the pre-consultation call regarding this file. As per our conversation, we are now submitting our formal application. Payment has already been made and I am adding the agencies you wanted circulated to this email.

This site did not meet the recommended setback for the tower. We proposed 2 other locations to the landowner however they were not accepted (see the Justification Report)

Attached are:

- 1. Justification report
- 2. Landowner authorization
- 3. Site sketch
- 4. Photo simulations of the tower

I look forward to working with you on the consultation portion of the application. If there is anything else you require, please let me know.

Regards, Sarah



Sarah Duncan

Government Relations

130, 482 South Service Road E, Oakville, ON, L6J 2X6, Canada T: 1-780-960-1950 C: (587) 894-0773 F: (780) 481-1373

forbesbrosgroup.com | [in]





TO BUILD THINGS THAT MATTER.



The information transmitted is intended only for the addressee and may contain confidential, proprietary and/or privileged material. Any unauthorized review, distribution or other use of or the taking of any action in reliance upon this information is prohibited. If you receive this in error, please contact the sender and delete or destroy this message and any copies.

**NOTICE: Effective October 6th, 2024, please be advised that the Saugeen Valley Conservation Authority Administration Office in Formosa is closed until further notice due to unforeseen circumstances. Please do not attempt to gain entry to the building during this time. Our response times may be slightly delayed. We appreciate your understanding and patience as we work to restore normal operations.

PRIVACY DISCLAIMER: This e-mail (including any attachments) may contain confidential, proprietary, and privileged information and unauthorized disclosure or use is prohibited. If you received this e-mail in error, please notify the sender and delete this e-mail from your system. SAUGEEN VALLEY CONSERVATION AUTHORITY.

Re: Proposed installation of a communications facility at 084231 Southgate road 08.

To whom it may concern:

Concern #1


I have seen the stakes in the ground for this proposed installation. They are barely off the road allowance. Based on past experience, there is no way that the township would let me build anything that close to the road allowance and I have paid taxes in this township for over 50 years.

Concern # 2 (my main concern)

If this installation goes ahead, the tower will be within 200 feet of Cleason Martin's house. According to several websites I have checked, the minimum separation is 240 metres or 6 times the height of the tower: in this case 270 metres. I find it hard to believe that the township or Xplore inc. would consider building a lightning magnet so close to a residence. I have seen what happens when lightning strikes the tallest object in the vicinity and travels in the ground. I have photos of 11 dead cows that were 80 yards away from the nearest tree when lightning struck that tree. Xplore inc. will argue that the tower will be properly grounded, but when that tower is hit with a 200 million volt lightning strike, the electrical energy has to go somewhere.

I received the letter from FB connect on Nov. 1st. On Nov. 4th I went to see Cleason about this letter. My question was, and I quote "I got this letter on Friday about a tower and I'm just wondering what's up with that?" Cleason's reply was, and I quote "I got that letter too and I'm not sure what that's all about". Apparently Xplore inc. was in to see him and wanted to build the tower behind his barn. He would not let them do that but told them to check the front of his property but stay off the workable land. They put stakes in the ground in front of his house and left. He was going to pull them out when the township put their sign beside them and he didn't think he should pull out a township sign.

Please be aware that I am not against a communication tower in the area. It would be nice to have better cell and internet service. I just think they need to put it in a much safer place for Cleason's sake.





Planning Justification Report

Xplore Inc.

Telecommunication Site: (ON8410)

Sarah Duncan, Government Affairs 10/7/2024

Xplore Inc justification for a proposal to erect a 45m tall self-support style communications structure and related equipment at 245019 Southgate Rd 24, Proton Station, ON



1.0 Introduction

FB Connect has been retained by Xplore Inc with respect to a proposal to build a new freestanding communications base station facility on the lands identified 245019 Southgate Rd 24, Proton Station. The purpose of this report is to provide analysis and justification in support of the proposed facility and to assist the land-use authority in providing comments on the proposed development.

2.0 Background

A continual growth in demand for wireless products and their associated services has created a need for increased wireless network infrastructure. Mobile phones and other wireless devices cannot operate without the necessary infrastructure, which is made up of transmitting and receiving antenna sites located on support structures, commonly referred to as "cell towers".

New infrastructure requirements are determined by monitoring the wireless network and identifying areas with weak or insufficient coverage. Xplore network planners isolate the areas requiring improvements and conduct coverage studies to determine the ideal co-ordinates for a new antenna base station. Real estate investigations determine feasible locations for new sites. New locations include existing towers (colocation), tall buildings or other feasible structures and of course new free-standing support structures.

3.0 Proposal

Xplore has proposed a new free standing 45.0m tall lite duty self support type communication facility ON8410. The proposal supports enhanced wireless voice & data coverage and capacity for the surrounding areas.

3.1 Location

Xplore's proposed location is on property described as 245019 Southgate Rd 24, Proton Station. The proposed facility would be located approximately 900m east of Southgate Township 61 Road and Concession Road 20 (Figure 1 & 2).

The tower is proposed to be located on the west side of the property and has the geographic coordinates:

Latitude: 44.144585 Longitude: -80.615179



Figure 1- Area Map



Figure 2 – Tower Location





3.2 Design

Xplore has proposed a 45.0m tall lite duty self support style structure within a 3m x 3m area, transmitting and receiving antennas, and radio equipment (see Figure 3). Xplore currently has equipment on the existing silo however, it can no longer accommodate additional technologies. The silo site will be decommissioned upon the completion of this tower.

The tower height allows the antenna equipment to propagate wireless signals over top of obstacles (trees, buildings, varying topography) and maintain line of sight connections to other Xplore facilities in the network.

The proposed installation provides an opportunity to accommodate future technologies as well as potential co-location with other licensed carriers, thus limiting the number of new tower structures required in the area.

Figure 3 - Tower Elevation





4.0 Rationale

The selection of a wireless communications site works similarly to fitting a piece into a puzzle. In this case, the puzzle is a complex radio network. Client demand, radio frequency engineering principles, local topography and land use opportunities working in concert with one another direct the geography of Xplore sites.

In identifying a potential tower location and design, Xplore examined the local area, assessed the visibility of the structure and considered possible tower designs. Xplore evaluated the best location for a new facility using the following criteria;

4.1 Technical Requirements

The performance of a wireless network is dependent on the geographical location of its equipment, height of its antennas, line of sight requirements, the demand customers place on the network, as well as proximity to the network users. In expanding its wireless network, Xplore is seeking to improve service for areas near Boothville.

Xplore can achieve enhanced coverage and capacity with the proposed facility ON8410.

4.2 Evaluation of Existing Structures

Co-location and rooftop deployment are the first locations considered in achieving new coverage objectives. In order for site sharing to be considered technically feasible, existing telecommunication sites and other tall structures must be located within the search area prescribed by Xplore network planners and engineers. These locations must also provide adequate deployment height and structural capacity to hold additional equipment.

Site sharing investigations revealed that there are no existing facilities within 500m of Xplore's proposed location.





4.3 Land-use Consideration

The site is located on property designated Agriculture (A1) and the subject property is abutted by additional Agricultural lands. The distance to the closest residential property from the tower is approximately 250m.

Given the coverage objectives of this site we feel it is the best possible location. The proposed facility will enhance coverage for surrounding area as well as to travellers along the roadways while maintaining a significant setback to any Natural Heritage uses.

5.0 Review of Development Plan

5.1 Municipal Consultation Process

Xplore is regulated and licensed by Industry Canada to provide inter-provincial wireless voice and data services. As a federal undertaking, Xplore is required by Industry Canada to consult with land-use authorities in siting new mobile base station locations.

The consultation process established under Industry Canada's authority is intended to provide the local land-use authorities an opportunity to address land-use concerns while respecting the federal government's exclusive jurisdiction in the siting and operation of wireless voice and data systems.

As the provisions of the Ontario Planning Act and other municipal by-laws and regulations do not apply to federal undertakings, wireless communication facilities are not required to obtain municipal permits of any kind. Xplore is required to follow established and documented telecommunication protocols or processes set forth by land-use authorities.

5.2 Public Consultation

In accordance with Industry Canada procedures, public consultation is required for most new telecommunication facility proposals. Per Industry Canada's guidelines default public consultation is conducted via written notification to property owners within three times (3x) the height of the tower measured from the base or outer most point of the tower. Depending on the height of the proposed facility a public notice in a locally circulated newspaper may also be warranted.

Both forms of notice must contain basic information about the proposal (location, design etc.) as well as contact information for the proponent and a thirty (30) day window to submit comments or questions to the proponent.

Public consultation requirements may vary where an established local policy or protocol is in effect.

5.3 Federal Requirements

In addition to the requirements for consultation with municipal authorities and the public, Xplore must also fulfill other important obligations including the following:

Canadian Environmental Assessment Act

Industry Canada requires that the installation and modification of antenna systems be completed in a manner that complies with appropriate environmental legislation. This includes the Canadian



Environmental Assessment Act, 2012 (CEAA 2012), where the antenna system is incidental to a physical activity or project designated under CEAA 2012 or is proposed to be located on federal lands.

Xplore attests that the antenna system proposed will be installed and operated in a manner that respects the local environment and complies with all statutory requirements.

Transport Canada's Aeronautical Obstruction Marking Requirements

Aerodrome safety is under the exclusive jurisdiction of NAV Canada and Transport Canada. An important obligation of wireless proponents is to comply with Transport Canada / NAV Canada aeronautical safety requirements. Transport Canada performs an assessment of the proposal with respect to the potential hazard to air navigation and notifies Xplore of any painting and/or lighting requirements for the antenna system. The necessary applications have been submitted.

For additional information, please see the Transport Canada website at: http://www.tc.gc.ca/eng/civilaviation/regserv/cars/part6-standards-standards621-3808.htm

Health Canada's Safety Code 6 Compliance

Health Canada is responsible for research and investigation to determine and promulgate health protection limits for exposure to radio-frequency (RF) electromagnetic energy. Accordingly, Health Canada has developed a guideline entitled "Limits of Human Exposure to Radiofrequency Electromagnetic Fields in the Frequency Range from 3Khz to 300Ghz – Safety Code 6". The exposure limits specified in Safety Code 6 are established by reviewing all peer-reviewed scientific research in the area of human health and RF exposure. Included in this review are hundreds of studies conducted over the past 50 years.

Radiocommunication, including technical aspects related to broadcasting, is under the responsibility of the Ministry of Industry (Industry Canada) which has the power to establish standards, rules, policies and procedures. Industry Canada, under this authority has adopted Safety Code 6 for the protection of the general public. With this adoption, Industry Canada requires all proponents and operators to ensure that their installations comply with Safety Code 6 at all times, including any changes to the code and including any combined effects from other installations in the nearby radio environment.

Xplore attests that the radio antenna system described will comply with Health Canada's Safety Code 6 limits, as may be amended from time to time, for the protection of the general public including any combined effects of additional carrier co-locations and nearby installations within the local radio environment.

Engineering Practices

Xplore attests that the radio antenna system as proposed for this site will be constructed in compliance with the National Building Code and the Canadian Standards Association and comply with good engineering practices including structural adequacy.

6.0 Summary and Conclusion

As communities continue to grow to depend on wireless products and their services, it will be necessary to improve network coverage and quality. Improving network coverage and quality is achieved by



increasing mobile base station infrastructure to fill coverage gaps and increase capacity for current and future wireless users.


In response to the demand for high quality wireless services in Ontario, specifically in the area of the Township of Southgate, Xplore has proposed a communications site that achieves the technical requirements of the network while maintaining a significant setback to any residential land uses.

I look forward to working with the Municipality in providing enhanced wireless services to the community. Should you require any further information please do not hesitate to contact me at 587.894.0773or by email at sduncan@forbesbrosltd.ca

Sincerely,

Sarah Duncan

Sarah Duncan, Government Affairs FB Connect 482 South Service Road East, Unit 130 Oakville, ON L6J 2X6









October 29, 2024

Dear Current Resident / Owner,

Re: INFORMATION PACKAGE FOR AN XPLORE INC. COMMUNICATIONS FACILITY

PROPOSAL AT 245019 SOUTHGATE ROAD 24, PROTON STATION, ON.

Coordinates: Latitude: 44.144585 Longitude: -80.615179

Xplore Inc. Communications Site: ON8410 Boothville

FB Connect, in our capacity as agent to Xplore Inc. is submitting this information package to formalize the consultation process related to the installation and operation of a communications facility. We have been in discussions with the Township of Southgate to begin the local public consultation process. This letter serves as an invitation to submit any questions or comments to the proponent or municipality (details below).

THIS NOTICE serves as an invitation to any interested members of the public to submit comments/ questions to the individuals listed below by **December 7**, **2024**.

A **virtual** public meeting will be held on **November 27**, **2024**, **at 1:00PM**. Public comments and virtual attendance are welcome. To request information regarding the meeting, please contact Sarah Duncan or the Township of Southgate using the contact details below prior **to November 27**, **2024**.

PLEASE TAKE NOTICE the approval of this site and its design is under the exclusive jurisdiction of the Government of Canada through Innovation, Science and Economic Development Canada (ISED). For more information on the federal process pertaining to these installations please contact the local ISED office at: spectrumwodo-spectrebdsoo@ised-isde.gc.ca OR Tel: 1-855-465-6307.

NOTE: If you wish to speak at the meeting or join electronically, please register in advance by contacting the Clerk, Lindsey Green using the contact information below:

Igreen@southgate.ca or 519-923-2110 ext. 230

The meeting will be livestreamed on the Township YouTube Channel: https://www.youtube.com/user/SouthgateTownship



Proposed Site and Background Information

Xplore Inc.'s installation is proposed to be built on the subject property located approximately The proposed facility would be located approximately 900m east of Southgate Township 61 Road and Concession Road 20 (see Location Map). The proposed installation is required to provide Xplore Inc. customers with improved internet network coverage and data services.

Location Map (not to scale)



Tower Location Map (not to scale)



Page 2



Existing Infrastructure and Alternate Locations

Prior to proposing a new freestanding mobile base station facility, the area is investigated for existing tower infrastructure and/or tall structures suitable for antenna deployment.


Our investigations showed there are no existing tower facilities within 0.5km of Xplore Inc.'s proposed location.

The proposed Xplore Inc. installation provides an opportunity to accommodate colocation with other licensed carriers, thus limiting the number of new tower structures required in the area.



The Proposed Installation

The proposed installation is a lite duty self support style communications structure. The tower installation is a triangular structure and will be 45m in height and occupy a footprint of approximately 3 metres by 3 metres. The tower will have an anti-climb mechanism. Transmitting and receiving antenna equipment is mounted to the upper portion of the structure as well as provisions for future technology services.



Page 3





Above: Photosim of the proposed tower before and after-looking north on Southgate Road 24

Federal Requirements

In addition to the requirements for consultation with municipal authorities and the public, Xplore Inc. must also fulfill other important obligations including the following:

Impact Assessment Act (IAA) Formerly Canadian Environmental Assessment Act Innovation, Science and Economic Development Canada ("ISED" formerly Industry Canada) requires that the installation and modification of antenna systems be done in a manner that complies with appropriate environmental legislation. This includes the Impact Assessment Act, 2019 (IAA), where the antenna system is incidental to a physical activity or project designated under IAA, or is located on federal lands.

Xplore Inc. attests that the radio antenna system as proposed for this site is not located within federal lands or forms part of or incidental to projects that are designated by the Regulations Designating Physical Activities or otherwise designated by the Minister of the Environment as requiring an environmental assessment. In accordance with the Impact Assessment Act, this installation is excluded from assessment.

For additional detailed information, please consult the Impact Assessment Act at: https://laws-lois.justice.gc.ca/eng/acts/l-2.75/

Engineering Practices

Xplore Inc. attests that the radio antenna system as proposed for this site will be constructed in compliance with the National Building Code and The Canadian Standard Association and respect good engineering practices including structural adequacy.



Transport Canada's Aeronautical Obstruction Marking Requirements

Xplore Inc. attests that the radio antenna system described in this notification package will be installed and operated on an ongoing basis to comply with Transport Canada and NAV Canada aeronautical safety requirements. Xplore Inc. has submitted the necessary application to Transport Canada.

For additional detailed information, please consult Transport Canada at: http://www.tc.gc.ca/eng/civilaviation/regserv/cars/part6-standards-standard621-3808.htm

Health Canada's Safety Code 6 Compliance

Xplore Inc. attests that the radio antenna system described in this notification package will be installed and operated on an ongoing basis so as to comply with Health Canada's Safety Code 6, as may be amended from time to time, for the protection of the general public including any combined operation of additional carrier co-locations and nearby installations within the local radio environment.

More information in the area of RF exposure and health is available at the following web site: Safety Code 6: https://www.canada.ca/en/health-radiation/consumer-radiation/radiofrequency-fields.html and <a href="https://www.canada.ca/en/health-canada/services/environmental-workplace-health/reports-publications/radiation/safety-code-6-health-canada-radiofrequency-exposure-guidelines-environmental-workplace-health-health-canada.html

Innovation, Science and Economic Development Canada (ISED) Spectrum Management

Please be advised that the licensing of this site and its design is under the exclusive jurisdiction of the Government of Canada through CRTC and ISED. Information relating to ISED's public consultation guidelines *CPC-2-0-03 – Radiocommunication and Broadcasting Antenna Systems* is available at http://www.ic.gc.ca/eic/site/smt-gst.nsf/eng/sf08777.html or you may contact the local ISED office at: 4475 North Service Road, Suite 100

Burlington, ON L7L 4X7 Fax: 905-639-6551

Email: spectrumswodo-spectrebdsoo@ised-isde.gc.ca

Municipal and Public Consultation

In accordance with the ISED consultation guidelines "Radiocommunication and Broadcasting Antenna Systems (CPC-2-0-03)" and the Township of Southgate's "Communication Tower & Antenna Projects Planning approval Policy & Guidance Document", this information package has been mailed to all property owners within 120m of the subject property.

FB Connect on behalf of Xplore Inc. Communications is committed to effective municipal and public consultation. This notice serves as invitation to submit comments in writing to the proponent. Please provide written comments and feedback to the contact provided below by **XXXX**, **2024**.

Contact Information:

FB Connect

Sarah Duncan Government & Public Relations 482 South Service Road E, Suite 130 Oakville, ON L6J 2X6 Phone: (587) 894-0773

Email: sduncan@forbesbrosltd.ca

Township of Southgate

Victoria Mance, Junior Planner 185667 Grey County Road 9 Dundalk, Ontario N0C 1B0 Tel: 519-923-2110 ext. 235 Email: vmance@southgate.ca

Township of Southgate

185667 Grey County Road 9, Dundalk, ON NOC 1B0

Jim Ellis,

Public Works Manager / Risk Management Official

Phone: 519-923-2110 ext. 250 Toll Free: 1-888-560-6607

> Fax: 519-923-9262 Cell: 519-378-3777

jellis@southgate.ca

Public Works Department

Date: October	31,	2024
---------------	-----	------

File No.: C28-24

Can a safe access be provided? Yes ⊠ No □

Road Drainage Concern: None Road Standard: Rural asphalt

Road Widening Necessary? Yes □ No 🗵

Entrance Requirements: Existing

Load Restricted Road: Yes ⊠

911 Civic Address sign is missing, requires green 911 sign

No □

Risk Management Office

Property is located in a Well Head Protection Area:

□ WHPA "A"

Comments:

- □ WHPA "B"
- □ WHPA "C"
- □ WHPA "D"
- Not Applicable

Comments:

Signed:_____

Jim Ellis, Public Works Manager / Risk Management Official

From: <u>Mike Oberle</u>
To: <u>Sarah Duncan</u>

Cc: Elisha Milne; Cc: Bill White; Victoria Mance; Group: Planning Dept Emails; Jim Ellis

Subject: SVCA comment-Application for Xplore Communication Tower: 245019 Southgate Rd 24, Proton Station (ON8410

Boothville)

Date: October 9, 2024 3:55:29 AM

Attachments: image002.png

image003.png LOA.pdf

ON8410 - Site Sketch 15-Sep-24.pdf ON8410 Boothville - Justification Report.pdf

Good day Sarah Duncan,

This email is further to the email of below regarding the above referenced project at the above referenced location.

Thank you for copying the SVCA.

Please be advised that although there is SVCA Approximate Screening Area (where review and permit may be required from the conservation authority prior to development), on the above referenced property, based on the plans and maps/sketches provided, the proposed tower will not be within the SVCA Approximate Screening Area, and so further review/permit from the SVCA is not required for the tower proposal.

Please be aware that if work to install utilities along Proton-Egremont Townline and/or Southgate Road 24 within the SVCA Approximate Screening Area is proposed, then review/permit from the SVCA may be required.

I trust that this is helpful.

For their refence, I am copying on this email, all those that you had copied.

Any questions, please ask.

Kind regards,

Mike

Michael Oberle

Environmental Planning Coordinator

Cell: 519-373-4175

1078 Bruce Road 12, PO Box 150, Formosa, ON NOG 1W0

m.oberle@svca.on.ca

www.saugeenconservation.ca

From: Sarah Duncan <sduncan@forbesbrosltd.ca>

Sent: October 7, 2024 4:15 PM

To: Elisha Milne <emilne@southgate.ca>

Cc: Bill White <bwhite@tritoneng.on.ca>; Victoria Mance <vmance@southgate.ca>; Group_PlanningDeptEmails@grey.ca; Southgate Mailbox <southgate@SVCA.ON.CA>;

jellis@southgate.ca; bfisher@southgate.ca

Subject: Application for Xplore Communication Tower: 245019 Southgate Rd 24, Proton Station (ON8410 Boothville)

**[CAUTION]: This email originated from outside of the organization. Do not click on links or open attachments unless you recognize the sender and know the content is safe.

Hello Elisha,

Thank you again for setting up the pre-consultation call regarding this file. As per our conversation, we are now submitting our formal application. Payment has already been made and I am adding the agencies you wanted circulated to this email.

This site met the recommended setback for the tower.

Attached are:

- 1. Justification report
- 2. Landowner authorization
- 3. Site sketch
- 4. Photo simulations of the tower

I look forward to working with you on the consultation portion of the application. If there is anything else you require, please let me know.

Regards, Sarah



Sarah Duncan

Government Relations

130, 482 South Service Road E, Oakville, ON, L6J 2X6, Canada T: 1-780-960-1950 C: (587) 894-0773 F: (780) 481-1373

forbesbrosgroup.com | [in]



TO BUILD THINGS THAT MATTER.



The information transmitted is intended only for the addressee and may contain confidential, proprietary and/or privileged material. Any unauthorized review, distribution or other use of or the taking of any action in reliance upon this information is prohibited. If you receive this in error, please contact the sender and delete or destroy this message and any copies.

PRIVACY DISCLAIMER: This e-mail (including any attachments) may contain confidential, proprietary, and privileged information and unauthorized disclosure or use is prohibited. If you received this e-mail in error, please notify the sender and delete this e-mail from your system. SAUGEEN VALLEY CONSERVATION AUTHORITY. Thank You!



Planning Justification Report

Xplore Inc.

Telecommunication Site: Orchardville (ON8457)

Sarah Duncan, Government Affairs 10/8/2024

Xplore Inc justification for a proposal to erect a 45m tall self-support style communications structure and related equipment at 223044 Southgate Rd. 22, Durham, ON



1.0 Introduction

FB Connect has been retained by Xplore Inc with respect to a proposal to build a new freestanding communications base station facility on the lands identified 223044 Southgate Rd. 22, Durham. The purpose of this report is to provide analysis and justification in support of the proposed facility and to assist the land-use authority in providing comments on the proposed development.

2.0 Background

A continual growth in demand for wireless products and their associated services has created a need for increased wireless network infrastructure. Mobile phones and other wireless devices cannot operate without the necessary infrastructure, which is made up of transmitting and receiving antenna sites located on support structures, commonly referred to as "cell towers".

New infrastructure requirements are determined by monitoring the wireless network and identifying areas with weak or insufficient coverage. Xplore network planners isolate the areas requiring improvements and conduct coverage studies to determine the ideal co-ordinates for a new antenna base station. Real estate investigations determine feasible locations for new sites. New locations include existing towers (colocation), tall buildings or other feasible structures and of course new free-standing support structures.

3.0 Proposal

Xplore has proposed a new free standing 45.0m tall lite duty self support type communication facility ON8457. The proposal supports enhanced wireless voice & data coverage and capacity for the surrounding areas.

3.1 Location

Xplore's proposed location is on property described as 223044 Southgate Rd. 22, Durham. The proposed facility would be located approximately 300m east of Highway 6 and Southgate Township 22/21 Road (Figure 1 & 2).

The tower is proposed to be located on the north side of the property and has the geographic coordinates:

Latitude: 44.100057 Longitude: -80.800279



Figure 1- Area Map



Figure 2 – Tower Location





3.2 Design

Xplore has proposed a 45.0m tall lite duty self support style structure within a 3m x 3m area, transmitting and receiving antennas, and radio equipment (see Figure 3). Xplore currently has equipment on the existing silo however, it can no longer accommodate additional technologies. The silo site will be decommissioned upon the completion of this tower.

The tower height allows the antenna equipment to propagate wireless signals over top of obstacles (trees, buildings, varying topography) and maintain line of sight connections to other Xplore facilities in the network.

The proposed installation provides an opportunity to accommodate future technologies as well as potential co-location with other licensed carriers, thus limiting the number of new tower structures required in the area.

Figure 3 - Tower Elevation





4.0 Rationale

The selection of a wireless communications site works similarly to fitting a piece into a puzzle. In this case, the puzzle is a complex radio network. Client demand, radio frequency engineering principles, local topography and land use opportunities working in concert with one another direct the geography of Xplore sites.

In identifying a potential tower location and design, Xplore examined the local area, assessed the visibility of the structure and considered possible tower designs. Xplore evaluated the best location for a new facility using the following criteria;

4.1 Technical Requirements

The performance of a wireless network is dependent on the geographical location of its equipment, height of its antennas, line of sight requirements, the demand customers place on the network, as well as proximity to the network users. In expanding its wireless network, Xplore is seeking to improve service for areas northeast of Mount Forest.

Xplore can achieve enhanced coverage and capacity with the proposed facility ON8457.

4.2 Evaluation of Existing Structures

Co-location and rooftop deployment are the first locations considered in achieving new coverage objectives. In order for site sharing to be considered technically feasible, existing telecommunication sites and other tall structures must be located within the search area prescribed by Xplore network planners and engineers. These locations must also provide adequate deployment height and structural capacity to hold additional equipment.

Site sharing investigations revealed that there are no existing facilities within 500m of Xplore's proposed location.





4.3 Land-use Consideration

The site is located on property designated Agriculture (A1) and the subject property is abutted by additional Agricultural lands. The distance to the closest residential property from the tower is approximately 180m.

Given the coverage objectives of this site we feel it is the best possible location. The proposed facility will enhance coverage for surrounding area as well as to travellers along the roadways while maintaining a significant setback to any Natural Heritage uses. Although the Township's Policy's recommends a setback from property lines, it was not possible at this location. In working with the landowner, a few locations near their buildings were ruled out (cattle field/slope & east side is an operating business). In order to have minimal interference with active agricultural areas, we have pushed the site into the northeast corner of the field.

5.0 Review of Development Plan

5.1 Municipal Consultation Process

Xplore is regulated and licensed by Industry Canada to provide inter-provincial wireless voice and data services. As a federal undertaking, Xplore is required by Industry Canada to consult with land-use authorities in siting new mobile base station locations.

The consultation process established under Industry Canada's authority is intended to provide the local land-use authorities an opportunity to address land-use concerns while respecting the federal government's exclusive jurisdiction in the siting and operation of wireless voice and data systems.

As the provisions of the Ontario Planning Act and other municipal by-laws and regulations do not apply to federal undertakings, wireless communication facilities are not required to obtain municipal permits of any kind. Xplore is required to follow established and documented telecommunication protocols or processes set forth by land-use authorities.

5.2 Public Consultation

In accordance with Industry Canada procedures, public consultation is required for most new telecommunication facility proposals. Per Industry Canada's guidelines default public consultation is conducted via written notification to property owners within three times (3x) the height of the tower measured from the base or outer most point of the tower. Depending on the height of the proposed facility a public notice in a locally circulated newspaper may also be warranted.

Both forms of notice must contain basic information about the proposal (location, design etc.) as well as contact information for the proponent and a thirty (30) day window to submit comments or questions to the proponent.

Public consultation requirements may vary where an established local policy or protocol is in effect.

5.3 Federal Requirements

In addition to the requirements for consultation with municipal authorities and the public, Xplore must also fulfill other important obligations including the following:



Canadian Environmental Assessment Act

Industry Canada requires that the installation and modification of antenna systems be completed in a manner that complies with appropriate environmental legislation. This includes the Canadian Environmental Assessment Act, 2012 (CEAA 2012), where the antenna system is incidental to a physical activity or project designated under CEAA 2012 or is proposed to be located on federal lands.

Xplore attests that the antenna system proposed will be installed and operated in a manner that respects the local environment and complies with all statutory requirements.

Transport Canada's Aeronautical Obstruction Marking Requirements

Aerodrome safety is under the exclusive jurisdiction of NAV Canada and Transport Canada. An important obligation of wireless proponents is to comply with Transport Canada / NAV Canada aeronautical safety requirements. Transport Canada performs an assessment of the proposal with respect to the potential hazard to air navigation and notifies Xplore of any painting and/or lighting requirements for the antenna system. The necessary applications have been submitted.

For additional information, please see the Transport Canada website at: http://www.tc.gc.ca/eng/civilaviation/regserv/cars/part6-standards-standards621-3808.htm

Health Canada's Safety Code 6 Compliance

Health Canada is responsible for research and investigation to determine and promulgate health protection limits for exposure to radio-frequency (RF) electromagnetic energy. Accordingly, Health Canada has developed a guideline entitled "Limits of Human Exposure to Radiofrequency Electromagnetic Fields in the Frequency Range from 3Khz to 300Ghz – Safety Code 6". The exposure limits specified in Safety Code 6 are established by reviewing all peer-reviewed scientific research in the area of human health and RF exposure. Included in this review are hundreds of studies conducted over the past 50 years.

Radiocommunication, including technical aspects related to broadcasting, is under the responsibility of the Ministry of Industry (Industry Canada) which has the power to establish standards, rules, policies and procedures. Industry Canada, under this authority has adopted Safety Code 6 for the protection of the general public. With this adoption, Industry Canada requires all proponents and operators to ensure that their installations comply with Safety Code 6 at all times, including any changes to the code and including any combined effects from other installations in the nearby radio environment.

Xplore attests that the radio antenna system described will comply with Health Canada's Safety Code 6 limits, as may be amended from time to time, for the protection of the general public including any combined effects of additional carrier co-locations and nearby installations within the local radio environment.

Engineering Practices

Xplore attests that the radio antenna system as proposed for this site will be constructed in compliance with the National Building Code and the Canadian Standards Association and comply with good engineering practices including structural adequacy.



6.0 Summary and Conclusion

As communities continue to grow to depend on wireless products and their services, it will be necessary to improve network coverage and quality. Improving network coverage and quality is achieved by increasing mobile base station infrastructure to fill coverage gaps and increase capacity for current and future wireless users.


In response to the demand for high quality wireless services in Ontario, specifically in the area of the Township of Southgate, Xplore has proposed a communications site that achieves the technical requirements of the network while maintaining a significant setback to any residential land uses.

I look forward to working with the Municipality in providing enhanced wireless services to the community. Should you require any further information please do not hesitate to contact me at 587.894.0773or by email at sduncan@forbesbrosltd.ca

Sincerely,

Sarah Duncan

Sarah Duncan, Government Affairs FB Connect 482 South Service Road East, Unit 130 Oakville, ON L6J 2X6









October 29, 2024

Dear Current Resident / Owner,

Re: INFORMATION PACKAGE FOR AN XPLORE INC. COMMUNICATIONS FACILITY

PROPOSAL AT 223044 SOUTHGATE ROAD 22, DURHAM, ON.

Coordinates: Latitude: 44. 100057 Longitude: -80. 800279

Xplore Inc. Communications Site: ON8457 Orchardville

FB Connect, in our capacity as agent to Xplore Inc. is submitting this information package to formalize the consultation process related to the installation and operation of a communications facility. We have been in discussions with the Township of Southgate to begin the local public consultation process. This letter serves as an invitation to submit any questions or comments to the proponent or municipality (details below).

THIS NOTICE serves as an invitation to any interested members of the public to submit comments/ questions to the individuals listed below by **December 7, 2024**.

A **virtual** public meeting will be held on **November 27**, **2024**, **at 1:00PM**. Public comments and virtual attendance are welcome. To request information regarding the meeting, please contact Sarah Duncan or the Township of Southgate using the contact details below prior **to November 27**, **2024**.

PLEASE TAKE NOTICE the approval of this site and its design is under the exclusive jurisdiction of the Government of Canada through Innovation, Science and Economic Development Canada (ISED). For more information on the federal process pertaining to these installations please contact the local ISED office at: spectrumwodo-spectrebdsoo@ised-isde.gc.ca OR Tel: 1-855-465-6307.

NOTE: If you wish to speak at the meeting or join electronically, please register in advance by contacting the Clerk, Lindsey Green using the contact information below:

Igreen@southgate.ca or 519-923-2110 ext. 230

The meeting will be livestreamed on the Township YouTube Channel: https://www.youtube.com/user/SouthgateTownship



Proposed Site and Background Information

Xplore Inc.'s installation is proposed to be built on the subject property located approximately 300m east of Highway 6 and Southgate Township 22/21 Road (see Location Map). The proposed installation is required to provide Xplore Inc. customers with improved internet network coverage and data services.

Location Map (not to scale)



Tower Location Map (not to scale)





Existing Infrastructure and Alternate Locations

Prior to proposing a new freestanding mobile base station facility, the area is investigated for existing tower infrastructure and/or tall structures suitable for antenna deployment.

Our investigations showed there are no existing tower facilities within 0.5km of Xplore Inc.'s proposed location.

The proposed Xplore Inc. installation provides an opportunity to accommodate colocation with other licensed carriers, thus limiting the number of new tower structures required in the area.



The Proposed Installation

The proposed installation is a lite duty self support style communications structure. The tower installation is a triangular structure and will be 45m in height and occupy a footprint of approximately 3 metres by 3 metres. The tower will have an anti-climb mechanism. Transmitting and receiving antenna equipment is mounted to the upper portion of the structure as well as provisions for future technology services.







Above: Photosim of the proposed tower before and after-looking east on Southgate Road 22

Federal Requirements

In addition to the requirements for consultation with municipal authorities and the public, Xplore Inc. must also fulfill other important obligations including the following:

Impact Assessment Act (IAA) Formerly Canadian Environmental Assessment Act Innovation, Science and Economic Development Canada ("ISED" formerly Industry Canada) requires that the installation and modification of antenna systems be done in a manner that complies with appropriate environmental legislation. This includes the Impact Assessment Act, 2019 (IAA), where the antenna system is incidental to a physical activity or project designated under IAA, or is located on federal lands.

Xplore Inc. attests that the radio antenna system as proposed for this site is not located within federal lands or forms part of or incidental to projects that are designated by the Regulations Designating Physical Activities or otherwise designated by the Minister of the Environment as requiring an environmental assessment. In accordance with the Impact Assessment Act, this installation is excluded from assessment.

For additional detailed information, please consult the Impact Assessment Act at: https://laws-lois.justice.gc.ca/eng/acts/l-2.75/

Engineering Practices

Xplore Inc. attests that the radio antenna system as proposed for this site will be constructed in compliance with the National Building Code and The Canadian Standard Association and respect good engineering practices including structural adequacy.



Transport Canada's Aeronautical Obstruction Marking Requirements

Xplore Inc. attests that the radio antenna system described in this notification package will be installed and operated on an ongoing basis to comply with Transport Canada and NAV Canada aeronautical safety requirements. Xplore Inc. has submitted the necessary application to Transport Canada.

For additional detailed information, please consult Transport Canada at: http://www.tc.gc.ca/eng/civilaviation/regserv/cars/part6-standards-standard621-3808.htm

Health Canada's Safety Code 6 Compliance

Xplore Inc. attests that the radio antenna system described in this notification package will be installed and operated on an ongoing basis so as to comply with Health Canada's Safety Code 6, as may be amended from time to time, for the protection of the general public including any combined operation of additional carrier co-locations and nearby installations within the local radio environment.

More information in the area of RF exposure and health is available at the following web site: Safety Code 6: https://www.canada.ca/en/health-radiation/consumer-radiation/radiofrequency-fields.html and <a href="https://www.canada.ca/en/health-canada/services/environmental-workplace-health/reports-publications/radiation/safety-code-6-health-canada-radiofrequency-exposure-guidelines-environmental-workplace-health-health-canada.html

Innovation, Science and Economic Development Canada (ISED) Spectrum Management

Please be advised that the licensing of this site and its design is under the exclusive jurisdiction of the Government of Canada through CRTC and ISED. Information relating to ISED's public consultation guidelines *CPC-2-0-03 – Radiocommunication and Broadcasting Antenna Systems* is available at http://www.ic.gc.ca/eic/site/smt-gst.nsf/eng/sf08777.html or you may contact the local ISED office at: 4475 North Service Road, Suite 100

Burlington, ON L7L 4X7 Fax: 905-639-6551

Email: spectrumswodo-spectrebdsoo@ised-isde.gc.ca

Municipal and Public Consultation

In accordance with the ISED consultation guidelines "Radiocommunication and Broadcasting Antenna Systems (CPC-2-0-03)" and the Township of Southgate's "Communication Tower & Antenna Projects Planning approval Policy & Guidance Document", this information package has been mailed to all property owners within 120m of the subject property.

FB Connect on behalf of Xplore Inc. Communications is committed to effective municipal and public consultation. This notice serves as invitation to submit comments in writing to the proponent. Please provide written comments and feedback to the contact provided below by **XXXX**, **2024**.

Contact Information:

FB Connect

Sarah Duncan Government & Public Relations 482 South Service Road E, Suite 130 Oakville, ON L6J 2X6 Phone: (587) 894-0773

Email: sduncan@forbesbrosltd.ca

Township of Southgate

Victoria Mance, Junior Planner 185667 Grey County Road 9 Dundalk, Ontario NOC 1B0 Tel: 519-923-2110 ext. 235 Email: vmance@southgate.ca From: planning@grey.ca

To: Southgate Planning; Lindsey Green; Elisha Milne

Subject: County comments for Xplore Communication Tower - 223044 Southgate Rd. 22

Date: November 14, 2024 11:50:13 AM

County comments for Xplore Communication Tower - 223044 Southgate Rd. 22

Hello Southgate,

Please see below for the County comments for Other application Xplore Communication Tower - 223044 Southgate Rd. 22 - Orval & Danielle Rose Martin.

Schedule A of the County OP designates the subject lands as 'Rural' and 'Agricultural'. Section 8.9.4(1) states,

The County supports the provision of high quality telecommunications services throughout the entire County including broadband/fibre and cellular services both within settlement areas and rural areas.

Further, Section 8.9.4(5) of the County OP states,

Recognizing that telecommunications towers are exempt from municipal zoning by-laws and Section 41 of the Planning Act, municipalities are encouraged to work with Industry Canada to develop local telecommunication tower sitting protocols that:

a) Prefer a minimum 250 metre setback from all residential zones and dwellings wherever possible, unless necessary to provide adequate service to such areas;

The proposed telecommunication facility is located within agricultural lands and will increase the quality of telecommunications services. The proposed telecommunication facility has a setback of approximately 180 metres; therefore, County Planning staff recommend that the proposed tower be relocated 250 metres from the nearest dwelling not owned by the property owner, if possible.

Schedule A of the County OP indicates that the subject contains 'Hazard Lands'. The proposed development is located outside of the Hazard Lands; therefore, County Planning staff have no concerns.

County Planning Ecology staff have reviewed the subject application and have no concerns.

Provided that, if possible, the proposed tower be relocated 250 metres from the nearest dwelling not owned by the property owner; County Planning staff have no concerns with the subject application.

Please note, a paper copy will not be provided unless requested.

Let us know if you have any questions.			
Best regards,			
Derek McMurdie			
County of Grey, Owen Sound, ON			

Township of Southgate

185667 Grey County Road 9, Dundalk, ON NOC 1B0

Jim Ellis,

Public Works Manager / Risk Management Official jellis@southgate.ca

Phone: 519-923-2110 ext. 250
Toll Free: 1-888-560-6607
Fax: 519-923-9262
Cell: 519-378-3777

Public Works Department

Date:	Oct	ober	31,	2024
File N	0.:	C29-	24	

Can a safe access be provided? Yes ⊠ No □

Road Drainage Concern: None

Road Standard: Rural gravel

Road Widening Necessary? Yes □ No ⊠

Entrance Requirements: Existing

Load Restricted Road:

Yes ⊠

No 🗆

Comments:

Risk Management Office

Prope	rty is located in a Well Head Protection Area:
	WHPA "A"
	WHPA "B"
	WHPA "C"
	WHPA "D"
X	Not Applicable

Comments:

Signed:_____

Jim Ellis, Public Works Manager / Risk Management Official

From: <u>Mike Oberle</u>
To: <u>Sarah Duncan</u>

Cc: Elisha Milne; Bill White; Victoria Mance; Group PlanningDeptEmails@grey.ca; Jim Ellis; Phil Schram;

grey@ofa.on.ca

Subject: SVCA comment- Application for Xplore tower: 223044 Southgate Rd. 22, Durham (ON8457 Orchardville)

Date: October 9, 2024 4:10:18 AM

Attachments: image002.png image003.png

LOA.pdf

ON8457 - Site Sketch 01-Oct-24.pdf

ON8457 Orchardville - Justification Report FINAL.pdf

Good day Sarah Duncan,

This email is further to the email of below regarding the above referenced project at the above referenced location.

Thank you for copying the SVCA.

Please be advised that although there is SVCA Approximate Screening Area (where review and permit may be required from the conservation authority prior to development), on the above referenced property, based on the plans and maps/sketches provided, the proposed tower will not be within the SVCA Approximate Screening Area, and so further review/permit from the SVCA is not required for the tower proposal.

Please be aware that if work to install utilities along Highway 6 and/or Southgate Road 22 within the SVCA Approximate Screening Area is proposed, then review/permit from the SVCA may be required.

I trust that this is helpful.

For their refence, I am copying on this email, all those that you had copied.

Any questions, please ask.

Kind regards,

Mike

Michael Oberle

Environmental Planning Coordinator

Cell: 519-373-4175

1078 Bruce Road 12, PO Box 150, Formosa, ON NOG 1W0

m.oberle@svca.on.ca

www.saugeenconservation.ca

From: Sarah Duncan <sduncan@forbesbrosltd.ca>

Sent: October 8, 2024 10:31 PM

To: Elisha Milne <emilne@southgate.ca>

Cc: Bill White <bwhite@tritoneng.on.ca>; Victoria Mance <vmance@southgate.ca>; Group_PlanningDeptEmails@grey.ca; Southgate Mailbox <southgate@SVCA.ON.CA>;

jellis@southgate.ca; pschram@southgate.ca; grey@ofa.on.ca

Subject: Application for Xplore tower: 223044 Southgate Rd. 22, Durham (ON8457 Orchardville)

**[CAUTION]: This email originated from outside of the organization. Do not click on links or open attachments unless you recognize the sender and know the content is safe.

Hello Elisha,

Thank you again for setting up the pre-consultation call regarding this file. As per our conversation, we are now submitting our formal application. Payment has already been made and I am adding the agencies you wanted circulated to this email.

This site did not meet the recommended setback for the tower. Other locations on the property, close to the barn and on the east side were disqualified for various reasons (see the Justification Report).

Attached are:

- 1. Justification report
- 2. Landowner authorization
- **3.** Site sketch
- 4. Photo simulations of the tower

I look forward to working with you on the consultation portion of the application. If there is anything else you require, please let me know.

Regards, Sarah



Sarah Duncan

Government Relations

130, 482 South Service Road E, Oakville, ON, L6J 2X6, Canada T: 1-780-960-1950 C: (587) 894-0773 F: (780) 481-1373

forbesbrosgroup.com | in



TO BUILD THINGS THAT MATTER.



The information transmitted is intended only for the addressee and may contain confidential, proprietary and/or privileged material. Any unauthorized review, distribution or other use of or the taking of any action in reliance upon this information is prohibited. If you receive this in error, please contact the sender and delete or destroy this message and any copies.

PRIVACY DISCLAIMER: This e-mail (including any attachments) may contain confidential, proprietary, and privileged information and unauthorized disclosure or use is prohibited. If you received this e-mail in error, please notify the sender and delete this e-mail from your system. SAUGEEN VALLEY CONSERVATION AUTHORITY. Thank You!